Kelso City Council Agenda

Regular Meeting, 6:00 pm June 18, 2013 City Hall, Council Chambers 203 S. Pacific Kelso, WA 98626



Special accommodations for the handicapped and hearing impaired are available by special arrangement through the City Clerk's Office at 360-423-0900

Invocation:

Call to Order:

Roll Call to Council Members:

1. Approve Minutes:

1.1. June 4, 2013 – Regular Meeting

2. Public Hearing:

2.1. Six-Year Transportation Improvement Program Amendment

3. Consent Items:

3.1. Contract – Engineering Services 3.1.1. Brownfield Site Cleanup, 1124 N. Pacific Avenue 3.2. Auditing of Accounts

4. Citizen Business:

5. Council Business:

5.1. Agreement – Installation and Maintenance 5.1.1. Disc Golf Course

6. Action/Motion Items:

- 6.1. Resolution
 - 6.1.1. STIP Amendment

6.1.1.1. Yew Street Reconstruction Project 6.2. Ordinance, 2nd Reading

6.2.1. Title 17 Text Amendments Presentation

6.2.2. Zoning Ordinance

Kelso City Council Agenda

Regular Meeting, 6:00 pm June 18, 2013 City Hall, Council Chambers 203 S. Pacific Kelso, WA 98626



- 6.2.2.1. 17.08 Definitions
- 6.2.2.2. 17.15 Permitted, Administrative and Conditional Uses

Other Items:

- City Manager Report
- Staff/Dept Head Reports
- Council Reports
- Other Business
- Executive Session

Captain Dave Davis of the Salvation Army gave the invocation. Mayor David Futcher led the flag salute. The Regular Meeting of the Kelso City Council was called to order by Mayor David Futcher. Councilmembers in attendance were: Futcher, Lefebvre, Archer, Myers, McDaniel, Roberson and Schimmel.

<u>Minutes:</u> Upon motion by Councilmember Roberson, seconded by Councilmember Lefebvre, 'Approve the Minutes of the 5/21/13 Regular Meeting,' motion carried, all voting yes.

PRESENTATION:

"ASK" South Kelso Neighborhood Revitalization Closeout: Portland State University students John Verssue and Ashley Harris, accompanied by 4 other PSU students, gave a power point presentation regarding their South Kelso Plan. South Kelso was selected as the focus for their Masters of Urban and Regional Planning project. The team of students worked on this project for nearly 6 months. The presentation outlined 10 strategies in 5 focus areas: community organization, public safety, creating community gathering places, pedestrian safety, neighborhood appearance and downtown revitalization. Discussion from the Council and the audience followed.

MOTION ITEMS:

Ordinance No. (1st Reading) – Zoning Ordinance Amendments: The Deputy Clerk read the proposed ordinance by title only. Upon motion by Councilmember Lefebvre, seconded by Councilmember Myers, 'Pass on 1st reading, 'AN ORDINANCE OF THE CITY OF KELSO AMENDING PORTIONS OF THE ZONING ORDINANCE, TITLE 17, CHAPTERS 17.08 DEFINITIONS AND 17.15 PERMITTED, ADMINISTRATIVE AND CONDITIONAL USES, TO PROVIDE FOR NEW DEFINITIONS, ELIMINATE INCONSISTENCIES AND OMMISSIONS, REFORMAT FOR EASIER UNDERSTANDING AND TO ALLOW FOR CERTAIN NEW PROVISIONS MORE PARTICULARLY DESCRIBED HEREIN.' Community Development Manager Nancy Malone gave a power point presentation that highlighted the amendments to the ordinance. Discussion followed. Motion carried, all voting yes.

MANAGER'S REPORT:

Steve Taylor: 1) Introduced Amy Mullerleile as the new Assistant to the City Manager. 2) Reported that the old visitor center building has been removed and that the improvement plans are moving forward. 3) Commented that more iPad training can be provided to Council if desired. 4) Reported that the City received a park maintenance proposal from the County for their parks. He asked the Council to consider the proposal then contact him with their response within the next couple of weeks. 5) He commented that

the Transportation Benefit District \$20 vehicle tab fee comes into effect this month and that the deadline is approaching if the Council is interested in the .02% tax rate increase.

-2-

COUNCIL REPORTS:

<u>Rick Roberson:</u> 1) Provided a report on the Kelso Common's Park clean up event that took place on June 1st. A flag was mounted on top of the clock tower at the train station. 2) Provided a report on the last Cowlitz Economic Development Council meeting.

Dan Myers: Provided an update report on the latest actions of the Lower Columbia Community Action Plan.

<u>Kim Lefebvre:</u> Provided an update report on the latest actions of the 'Big Idea' Committee.

Todd McDaniel: No report.

Gary Archer: No report.

Gary Schimmel: No report.

David Futcher: Provided a report on the meeting with the representatives from the Three Rivers Mall.

EXECUTIVE SESSION:

The Council convened into Executive Session at 7:15 p.m. to discuss property acquisition and labor negotiations. The Executive Session is expected to last approximately 15 minutes. The attorney was present and there will be no action taken.

The Council reconvened into Regular Session at 7:44 p.m.

There being no further business, Mayor Futcher adjourned the meeting at 7:44 p.m.

MAYOR

DEPUTY CLERK

AGENDA SUMMARY SHEET **Business of the City Council** City of Kelso, Washington

SUBJECT TITLE:

Public Hearing for Resolution to amend the current Six-Year Transportation Improvement Program (2013 - 2018)

Agenda Item:

Dept. of Origin: Community Dev/Engineering

For Agenda of: June 18, 2013

PRESENTED BY:

Michael Kardas, P.E. Community Development Director/City Engineer

AGENDA ITEM ATTACHMENTS:

SUMMARY STATEMENT:

A public hearing is required to update the Six-Year Transportation Improvement Program.

Details have been made available in the Council agenda packet, under Action Items.

RECOMMENDED ACTION:

Cost of Item: _____

City Manager: Steve Taylor

AGENDA SUMMARY SHEET

Business of the City Council City of Kelso, Washington

SUBJECT TITLE:

Maul Foster & Alongi, Inc. Engineering Services for the cleanup of the former Terry's Salvage yard brownfield site 1124 N. Pacific Ave. Agenda Item:_____

Dept. of Origin: Community Development

For Agenda of: June 18, 2013

Cost of Item: \$132,700

PRESENTED BY:

Nancy Malone Planning Manager City Manager: <u>Steve Taylor</u>

AGENDA ITEM ATTACHMENTS:

Maul Foster & Alongi, Inc. Contract (scope of work and cost estimate)

SUMMARY STATEMENT:

The attached proposal is for Maul Foster & Alongi, Inc. (MFA) to provide engineering services for design and implementation of the cleanup of the former Terry's Salvage yard site at 1124 N. Pacific Avenue, Kelso, WA. These tasks represent the last steps in the cleanup process for the site. The proposal tasks include: remedial design and construction bid package preparation, permitting and agency negotiations, and construction oversight. The task descriptions and costs in this proposal align with the Department of Ecology and US Environmental Protection Agency grants which will cover 100% of the cleanup project.

The proposal does not include the actual costs of construction. The city will complete a public, competitive process to solicit bids from contractors to implement the cleanup action.

FINANCIAL:

Task	Maul	Foster & Alor	Subcontractors	Total				
TASK	Hours	Labor	Direct	Subcontractors	Total			
1 Remedial Design	144	\$15,930	\$445	\$8,625	\$25,000			
2 Permitting and Agency Negotiations	51	\$6,270	\$230	\$0	\$6,500			
3 Construction Oversight	436	\$47,680	\$12,759	\$29,061	\$89,500			
4 Reporting	105	\$11,305	\$395	\$0	\$11,700			
Total	736	\$81,185	\$13,829	\$37,686	\$132,700			
Total Estimated Cost \$132,700								

Notes:

This cost estimate does not represent a lump sum. MFA bills on a time and materials basis. MFA may apply money from one task to another to complete the scope of work.

<u>RECOMMENDED ACTION:</u>

Staff recommends council to approve the city manager's signature on the proposed contract with Maul Foster & Alongi, Inc.



May 30, 2013 Project No. P0443.02.04

Nancy Malone City of Kelso PO Box 819 Kelso, WA 98626

Re: Terry's Salvage Brownfield Cleanup Design and Construction Oversight

Dear Ms. Malone:

At your request, Maul Foster & Alongi, Inc. (MFA) has prepared this scope of work and cost estimate for engineering services for design and implementation of the cleanup of the Terry's Salvage brownfield site. These tasks represent the last steps in the cleanup process for the site. This proposal includes the following tasks: remedial design and construction bid package preparation, permitting and agency negotiations, and construction oversight. The task descriptions and costs in this proposal align with the Department of Ecology and US Environmental Protection Agency grants which will cover 100 percent of the cleanup project.

The proposal does not include the actual costs of construction. It is MFA's understanding that the City will complete a public, competitive process to solicit bids from contractors to implement the cleanup action.

SCOPE OF WORK

Task 1—Remedial Design

The objective of this task is to prepare detailed engineering plans and specifications for implementing the Cleanup Action Plan. This task will involve the following:

- Finalizing plans and specifications suitable for bidding. Primary features include:
 - Erosion control
 - Earthwork: excavation, backfill
 - Soil management and cap maintenance plan
- Support during bid process, including conducting site walk with potential bidders
- Construction Quality Assurance Plan
- Construction cost estimate update/refinement

Project No. P0443.02.04

Nancy Malone May 30, 2013 Page 2

- Ground penetrating radar and/or magnetometer survey of property to confirm presence or absence of underground storage tanks (UST).
- Removal of barrels of waste material generated during the site characterization process.

Task 2— Permitting and Agency Negotiations

State cleanup regulations allow a waiver for obtaining local jurisdictional permits, so long as the substantive requirements are met. The City may choose to obtain permits to address any potential public concerns or to provide an additional level of assurance. City permits (or their substantive equivalent) will include the following:

- Critical Area Ordinance Review
- Grading Permit: This is required for the planned soil excavation and backfilling.

Note: the Department of Ecology (Ecology) has conducted a State Environmental Policy Act (SEPA) review of the Cleanup Action Plan. It is assumed that this review will also satisfy any SEPA requirement for the issuance of the permits listed above.

MFA will conduct Endangered Species Act (ESA) review as required under USEPA Brownfield Cleanup Grant.

Ecology and USEPA will require that it review, comment, and approve draft and final design sets. Ecology and USEPA are committed partners in this project with the City and will provide the funding for the cleanup. It is expected that there will continue to be a significant level of communication and coordination between MFA, Ecology and USEPA to successfully implement this project.

Task 3—Construction Oversight

MFA engineers will provide construction oversight to ensure implementation meets the design and specifications and to address issues and changes that may arise during construction. This task will include the following elements:

- Provide support in negotiating contract terms, establishing schedule commitments, and addressing logistical matters with construction contractor
- Construction oversight, as required by Ecology and outlined in the Construction Quality Assurance Plan

Nancy Malone May 30, 2013 Page 3

Samples of soil from the Property will be collected and analyzed during the cleanup to guide the extent of excavation and management of soil. This will involve field screening, waste profiling, and confirmation sampling.

Field Screening. The MFA engineer providing construction oversight will take field readings of soil using specialized equipment (photoionization detector and x-ray fluorescence meter) to determine approximate contamination level and evaluate need to dig extra soil to achieve remediation goals.

Waste Profiling. Areas of high lead contamination will be managed separately from other soil during the cleanup. Soil with high lead levels will be stockpiled and treated to allow for disposal at a standard landfill. This process provides significant cost savings relative to disposal at a specialized hazardous materials landfill. However, it requires additional laboratory analysis and oversight as well. This involves:

- Collect samples of high lead level soil to determine if treatment is required prior to disposal
- Coordinate laboratory analysis, provide quality assurance/quality control, and analyze data
- Manage high lead level soil—inform contractor of appropriate disposal
- Waste volume and cost tracking

Confirmation Sampling. An MFA engineer will collect soil samples from the sidewalls and bottom of the excavation. The samples will be sent to a certified laboratory for analysis of chemicals of concern. The laboratory data will be screened, validated, and evaluated to determine if cleanup levels have been met.

Task 4—Reporting

As required by cleanup regulations and grant agreements, the City will need to provide a final report on implementation of the cleanup. This will include:

- As-built topographic survey
- Final report documenting completion of the project and showing that the City met its obligations under the Agreed Order and Cleanup Action Plan
- If needed, prepare Soil Management Plan to outline procedures for conducted earthwork on the property in the future that may encounter contaminated soils

Project No. P0443.02.04

Nancy Malone May 30, 2013 Page 4

left on-site. Note, the remediation is intended to remove all soils that exceed cleanup levels, but as a contingency in case of funding shortfall, material may be left on-site and capped with clean fill.

• Post-construction support and project closeout

BUDGET

The estimated cost to perform the proposed work is \$132,700 (see attached estimated budget). This cost estimate does not represent a lump sum. MFA bills for time and materials, consistent with the attached schedule of charges. Charges for work that is not part of the proposed scope of work are not included in the budget estimate. MFA may apply money from one task to another to complete the scope of work.

The estimated cost and proposed scope of work are based on information available to MFA at this time. If conditions change, unforeseen circumstances are encountered, or work efforts are redirected, the cost estimate may require modification.

SCHEDULE

MFA will begin work immediately upon receiving authorization to proceed. This proposal is valid for 60 days.

After you have reviewed this submittal, please call us to discuss the proposal in further detail. Please indicate your approval of the proposal by signing below and returning to us (electronic or hard copy). Please also retain a copy for your records.

Sincerely,

Maul Foster & Alongi, Inc.

Justin Clary, PE

Justin Clary, PE Principal Engineer

Michael Stringer Project Manager

Attachments: Estimated Budget Schedule of Charges General Terms and Conditions

The above proposal, including all attachments, has been read and understood and is hereby agreed to and accepted. It is agreed that the attached "Schedule of Charges,"

Project No. P0443.02.04

Nancy Malone May 30, 2013 Page 5

"General Terms and Conditions" (which contains a limitation of liability provision), and Addendum(s), if any, form an express part of the Contract, as evidenced by my signature below:

City of Kelso

(please print)

By	Date	
Name	Title	

Estimated Budget City of Kelso

Task	Maul	Foster & Alon	Subcontractors	Total	
lask	Hours	Hours Labor			
1 Remedial Design	144	\$15,930	\$445	\$8,625	\$25,000
2 Permitting and Agency Negotiations	51	\$6,270	\$230	\$0	\$6,500
3 Construction Oversight	436	\$47,680	\$12,759	\$29,061	\$89,500
4 Reporting	105	\$11,305	\$395	\$0	\$11,700
Total	736	\$81,185	\$13,829	\$37,686	\$132,700
	Total Estimated Cost		\$132,700		

Notes:

This cost estimate does not represent a lump sum. MFA bills on a time and materials basis. MFA may apply money from one task to another to complete the scope of work.



SCHEDULE OF CHARGES

PERSONNEL CHARGES

Principal	\$130 – 250/hour
Senior	
Project	\$95 - 120/hour
Staff	
GIS Professional	\$80 - 120/hour
Drafter/CADD Operator	\$55 - 85/hour
Technical Writer/Editor	
Administrative Assistant	\$50 - 85/hour
	· · · · ·

Depositions and expert witness testimony, including preparation time, will be charged at 150 percent of the above rates.

Travel time will be charged in accordance with the above rates.

OUTSIDE SERVICES

Charges for outside services, equipment, and facilities not furnished directly by Maul Foster & Alongi, Inc. will be billed at cost plus 10 percent. Such charges may include, but shall not be limited to the following:

Printing and photographic reproduction	Rented equipment
Rented vehicles	Shipping charges
Transportation on public carriers	Meals and lodging
Special fees, permits, insurance, etc.	Consumable materials

SUBCONTRACTORS

Charges for subcontractors will be billed at cost plus 15 percent.

DIRECT CHARGES

Vehicle per mile	\$0.75
------------------	--------

COMPUTER CHARGES

CADD, ArcGIS	\$20.00/hour
EQuIS, EVS, Modeling Applications	\$30.00/hour

FIELD EQUIPMENT

The rates for field equipment are set forth in the Field Equipment Rate Schedule.

DOCUMENT PRODUCTION

The rates for document production are set forth in the Document Production Rate Schedule.

RATE CHANGES

Schedule of Charges and Standard Equipment Rates are subject to change without notice.

BILLING AND PAYMENT

Invoices will be submitted monthly and shall be due and payable upon receipt. Interest at the rate of one and one-half percent (1.5%) per month, but not exceeding the maximum rate allowable by law, shall be payable on any amounts that are due but unpaid within (30) days from receipt of invoice, payment to be applied first to accrued late payment charges and then to the principal unpaid amount.



GENERAL TERMS AND CONDITIONS

ARTICLE 1—PROFESSIONAL RESPONSIBILITY

MFA shall perform the Services specified in this Agreement consistent with the level of care and skill ordinarily exercised by other professional consultants under similar circumstances at the same time the Services are performed; subject, however, to any express limitations established by the CLIENT as to the degree of care and amount of time and expense to be incurred and any other limitations contained in this Agreement. No other representation, warranty or guaranty, express or implied, is included in or intended by this Agreement or any other of MFA's services, proposals, agreements or reports contemplated by this Agreement.

ARTICLE 2—INDEPENDENT CONTRACTOR STATUS; LEGAL RELATIONSHIP

The parties intend that MFA, in performing Services specified in this Agreement, shall act as an independent contractor and shall have control of its work and the manner in which it is performed. MFA shall be free to contract for similar services to be performed for other individuals or entities while it is under contract with CLIENT.

The parties further intend that nothing in this Agreement shall be construed or interpreted as requiring MFA to assume the status of an owner, operator, generator, person who arranges for disposal, transporter or storer, as those terms, or any other similar terms, are used in any federal, state or local statute, regulation, order or ordinance governing the treatment, storage, handling and disposal of any toxic or hazardous substance or waste.

ARTICLE 3—BILLING AND PAYMENT

Invoices will be submitted monthly and shall be due and payable upon receipt. Payment shall be made to Maul Foster & Alongi, Inc. and delivered to:

Maul Foster & Alongi, Inc. 400 East Mill Plain Blvd., Suite 400 Vancouver, WA 98660

Interest at the rate of one and one-half percent (1.5%) per month, but not exceeding the maximum rate allowable by law, shall be payable on any amounts that are due but unpaid within thirty (30) days from receipt of invoice, payment to be applied first to accrued late payment charges and then to the principal unpaid amount. MFA may, at its option, withhold delivery of reports and any other data pending receipt of payment for services rendered. Remittance will be mailed to MFA at the address noted on such invoices or as MFA may otherwise advise.

ARTICLE 4—LIMITATION OF LIABILITY

CLIENT agrees to limit the liability of MFA, its officers, directors, shareholders, employees, agents and representatives (the "MFA Parties") to CLIENT for all claims and legal proceedings of any type arising out of or relating to the performance of Services under this Agreement (including, but not limited to, MFA's breach of the Agreement, its professional negligence, errors and omissions and other acts) to the greater of \$100,000 or the amount of MFA's Fee. Failure of CLIENT to give written notice to MFA of any claim of negligent act, error or omission within one (1) year of performance shall constitute a waiver of such claim by CLIENT. In no event shall MFA be liable for any direct, special or consequential loss or damages. MFA is solely responsible for performance of this contract, and no affiliated company, director, officer, employee, or agent shall have any legal responsibility hereunder, whether in contract or tort, including negligence.

ARTICLE 5—INDEMNIFICATION

Subject to the limitation of liability above, MFA shall indemnify, defend and hold CLIENT harmless from the proportionate share of any claim, suit, liability, damage, injury, cost or expense, including attorneys fees, or other loss (hereafter collectively called "Loss") arising out of (a) MFA Parties' breach of this Agreement or (b) MFA Parties' willful misconduct or negligence in connection with the performance of the Services under this Agreement.

CLIENT agrees to indemnify, defend and hold harmless MFA Parties from any Loss arising out of (a) CLIENT's breach of the Agreement, or (b) CLIENT's willful misconduct or negligence in connection with performance of the Agreement. To the extent such Loss is caused by MFA's negligence, CLIENT shall indemnify, defend, and hold MFA harmless from the proportional share of the Loss resulting from the acts or negligence of others.

ARTICLE 6-TERM OF AGREEMENT; TERMINATION

The obligations of the parties to indemnify and the limitations on liability set forth in this Agreement shall survive the expiration or termination of this Agreement.

ARTICLE 7—TIME OF PERFORMANCE/FORCE MAJEURE

MFA makes no warranties regarding the time of completion of Services, and shall not be in default of performance under this Agreement where such performance is prevented, suspended or delayed by any cause beyond MFA's control.

Neither party will hold the other responsible for damages for delays in performance caused by acts of God or other events beyond the control of the other party and which could not have been reasonably foreseen or prevented. If such events occur, it is agreed that both parties will use their best efforts to overcome all difficulties arising and to resume as soon as reasonably possible performance of Services under this Agreement. Delays within the scope of this provision will extend the contract completion date for specified services commensurately or will, at the option of either party, make this Agreement subject to termination or to renegotiation.

ARTICLE 8—SUSPENSION OF SERVICES

CLIENT may suspend further performances of Services by MFA by ten (10) days prior written notice. If payment of invoices by CLIENT is not maintained on a thirty (30) day current basis, MFA may suspend further performance until such payment is restored to a current basis. Suspensions for any reason exceeding thirty (30) days will, at the option of MFA, make this Agreement subject to termination or renegotiation.

All suspensions will extend the contract completion date for specified services commensurately, and MFA will be paid for services performed to the suspension date plus suspension charges. Suspension charges are defined as those charges relating to costs incurred which are directly attributable to suspension of services, including, but not limited to, personnel rescheduling, equipment rescheduling, and/or reassignment adjustments.

ARTICLE 9—CHANGED CONDITIONS

If, during the course of the performance of the Services under this Agreement, conditions or circumstances develop or are discovered which were not contemplated by MFA at the commencement of this Agreement, and which materially affect MFA's ability to perform the Services or which would materially increase the costs to MFA of performing the Services, then MFA shall notify the CLIENT in writing of the newly discovered conditions or circumstances, and CLIENT and MFA shall renegotiate in good faith the terms and conditions of this Agreement. If amended terms and conditions cannot be agreed upon within thirty (30) days after the mailing of such notice, MFA may terminate the Agreement and be compensated as set forth in the section of this Agreement entitled TERM OF AGREEMENT; TERMINATION.

ARTICLE 10—INSURANCE

MFA agrees to use its best efforts to maintain Professional Liability, Commercial General Liability, Automobile Liability, statutory Worker's Compensation and Employers' Liability insurance coverage during the period of performance of services hereunder in the following minimum amounts:

LIMITS OF LIABILITY

A. Worker's Compensation Employer's Liability Statutory \$1,000,000

B. Commercial General Liability (including Contractual Liability) Bodily Injury Property Damage

\$1,000,000 combined single limits for each occurrence or aggregate

C.	Comprehensive Automobile Liability (Owned, Hired, and Non-owned Vehicles) Bodily Injury Property Damage	\$1,000,000 combined single limits for each occurrence or aggregate	
D.	Professional Liability:	\$1,000,000 combined single limits for each occurrence or aggregate	

At CLIENT's request, insurance certificates will be provided by MFA to evidence such coverages.

ARTICLE 11—HAZARDOUS OR UNSAFE CONDITIONS

CLIENT has fully informed MFA of the type, quantity, and location of any hazardous, toxic, or dangerous materials or unsafe or unhealthy conditions which CLIENT knows or has reason to suspect exists at all real property where the Services are to be performed (the "Project Site"). CLIENT shall immediately inform MFA when it becomes aware of any new information as to the foregoing which may affect the project, such as information to constitute a CHANGED CONDITION subject to the provisions of Article 9 of this Agreement.

LIMITS OF LIABILITY

MFA shall not be responsible for the health and safety of any persons other than the MFA Parties, nor shall have any responsibility for the operations, procedures or practices of persons or entities other than the MFA Parties.

ARTICLE 12-RIGHT OF ENTRY AND UNAVOIDABLE DAMAGES

Client agrees to grant or arrange for right of entry when deemed necessary by MFA to perform the Services at the Project Site, whether or not the Project Site is owned by CLIENT. CLIENT recognizes that the use of investigative equipment and practices may unavoidably alter conditions or affect the environment at the Project Site. While MFA will take all reasonable precautions to minimize damage to the Project Site, the cost of repairing any such damage shall be borne by CLIENT, and it is understood that the correction of such damage is not part of the Services or the Fee contemplated by this Agreement.

ARTICLE 13—SUBCONTRACTORS

MFA may, in its sole discretion, subcontract for the services of others without obtaining CLIENT's consent where MFA deems it necessary or desirable to have others perform certain services. If MFA, in its sole discretion, deems it necessary or desirable to obtain Client's advance concurrence as to any proposed subcontract, MFA may make a written request to CLIENT to review the qualifications and suggested scope of work to be performed by such proposed subcontractor and CLIENT shall either grant or deny such concurrence within a reasonable time after receipt of such request.

ARTICLE 14—OWNERSHIP AND REUSE OF DOCUMENTS

All documents furnished by MFA pursuant to this Agreement are instruments of MFA's services. MFA may retain an ownership and property interest therein, and MFA shall, in its sole discretion, have the right to dispose of or retain all such documents. Such documents are not intended or represented to be suitable for reuse by CLIENT or others. Any such reuse without specific written verification and adaptation by MFA for the specific purpose intended will be at the reuser's sole risk and without liability or legal exposure to MFA. Any transfer of electronic data hereunder is solely for Client's convenience "as is" without warranty as to contents, and is not the project deliverable unless specifically agreed to the contrary. MFA disclaims all warranties express or implied with regard to any electronic data provided hereunder, including any warranties of mechantability or fitness for a particular purpose.

ARTICLE 15—NO THIRD PARTY BENEFICIARIES

There are no third party beneficiaries of this Agreement, and no third party shall be entitled to rely upon any work performed or reports prepared by MFA hereunder for any purpose whatsoever. CLIENT shall indemnify and hold MFA harmless against any liability to any third party for any Loss arising out of or relating to the reliance by any such third party on any work performed or reports issued by MFA hereunder.

ARTICLE 16—DESIGNS AND DISCOVERIES

In the course of providing Services to CLIENT, MFA may utilize or develop designs, ideas, discoveries, inventions, or improvements of these (collectively "Ideas"), made by the MFA Parties. CLIENT agrees that MFA's utilization or development

of such Ideas does not grant CLIENT any right in the form or ownership or license to such Ideas. All Ideas utilized or developed while providing CLIENT Services shall be deemed to be property of MFA.

ARTICLE 17—LAWS AND REGULATIONS

Both parties will be entitled to regard all applicable laws, rules, regulations and orders issued by any federal, state, regional or local regulatory body as valid and may act in accordance therewith until such time as the same may be modified or superseded by such regulatory body or invalidated by final judgment in a court of competent jurisdiction, unless prior to such final judicial determination, the effectiveness of such law, rule or regulation has been stayed by an appropriate judicial or administrative body having jurisdiction.

In the event there are changes in existing laws, codes, regulations, orders or ordinances, or the interpretation thereof, following the performance of professional services, CLIENT agrees to defend, indemnify and hold MFA harmless from any and all claims, including claims for fines or penalties imposed, resulting from or alleged to have resulted from noncompliance with or nonincorporation of such changes in professional services prior to the effectiveness of such changes.

ARTICLE 18—ASSIGNMENT

Neither party to this Agreement may delegate, assign, or otherwise transfer its rights and interests or duties and obligations under this Agreement without prior written consent of the other party.

ARTICLE 19—ATTORNEYS' FEES AND COSTS

If any action or proceeding is commenced to enforce or interpret any of the terms or conditions of this Agreement or the performance thereof, including the collection of any payments due hereunder, the prevailing party will be entitled to recover all reasonable attorneys' fees, costs and expenses, including staff time at current billing rates, court costs, and other claim-related expenses.

If MFA is requested to respond to any mandatory orders for the production of documents or witnesses on CLIENT's behalf regarding work performed by MFA, CLIENT agrees to pay all costs and expenses incurred by MFA not reimbursed by others in responding to such order, including attorney's fees, staff time at current billing rates and reproduction expenses.

ARTICLE 20—GOVERNING LAW

This Agreement shall be subject to, interpreted and enforced according to the laws of the State from which MFA's services are procured.

ARTICLE 21—SEVERABILITY

Any provision of this Agreement held in violation of any law will be deemed stricken and all remaining provisions shall continue valid and binding upon the parties. The parties will attempt in good faith to replace any invalid or unenforceable provision(s) of this Agreement with provisions which are valid and enforceable and which come as close as possible to expressing the intention of the original provisions.

ARTICLE 22—ENTIRE AGREEMENT

This Agreement constitutes the entire agreement between CLIENT and MFA. It supersedes any and all prior written or oral agreements, negotiations, or proposals, or contemporaneous communications with respect to the subject matter hereof, and has not been induced by any representations, statements, or agreements other than those herein expressed. No amendment to this Agreement hereafter made between the parties will be binding on either party unless reduced to writing and signed by authorized representatives of both parties.

AGENDA SUMMARY SHEET Business of the City Council City of Kelso, Washington

SUBJECT TITLE:

Authorization for Interstate Pest Management to Install and Maintain a Disc Golf Course at Tam O'Shanter Park

PRESENTED BY:

David M. Sypher, P.E. Public Works Director Agenda Item:_____

Dept. of Origin: Park & Recreation Division

For Agenda of: June 18, 2013

Cost of Item: N/A

City Manager: <u>Steve Taylor</u>

AGENDA ITEM ATTACHMENTS:

Descriptive Pictures Project Outline Disc Golf Demographics Course Map Course GPS Coordinates

<u>SUMMARY STATEMENT</u>:

Brandon Thorstenson from Interstate Pest Management presented a Tam O'Shanter Disc Golf proposal to the Park Board on February 21, 2013. After input from members the course was staked out and visited and reviewed by the Board and stakeholders. At their May 16, 2013 meeting, they passed an official recommendation to Council to approve the installation of the course.

The course is non obtrusive and can be played year round. It also has the ability to attract tourists as well as visitors to league matches. The attached course map is not to scale. The boundaries are exaggerated to provide course clarity. The actual course is largely restricted to the toe of the dike.


Brandon has obtained approval from Super 8, the Kelso School District and the Diking District (who are the neighboring stakeholders) on the proposed location of the course.

<u>RECOMMENDED ACTION:</u>

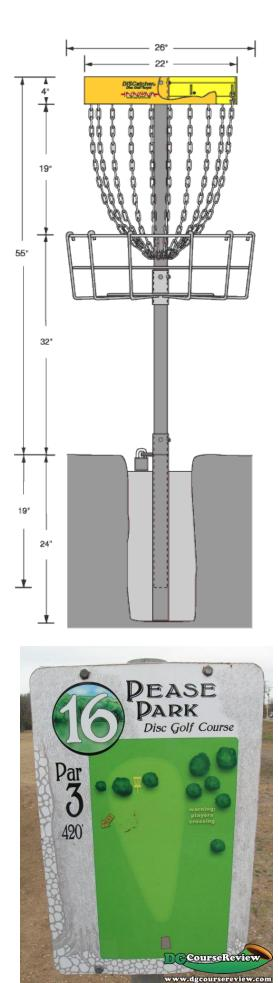
The Park Board recommends Council make a motion approving the installation and maintenance of a Disc Golf course at Tam O'Shanter Park by Interstate Pest Management.













INTERSTATE PEST MANAGEMENT P.O. Box 248 Kelso WA 98626 1.888.844.4476 Fax360.636.4510 brandon@interstatepest.com interstatepest.com

Project Outline

What is Disc Golf

Disc golf is played much like traditional golf. Instead of a ball and clubs, however, players use a flying disc. The sport was formalized in the 1970's, and shares with "ball golf" the object of completing each hole in the fewest number of strokes (or, in the case of disc golf, fewest number of throws). A golf disc is thrown from a tee area to a target basket which is the "hole". As a player progresses down the fairway, he or she must make each consecutive shot from the spot where the previous throw has landed. The trees, shrubs, and terrain changes located in and around the fairways provide challenging obstacles for the golfer. Finally, the "putt" lands in the basket and the hole is completed. Disc golf shares the same joys and frustrations of traditional golf, whether it's sinking a long putt or hitting a tree halfway down the fairway. There are few differences, though. Disc golf does not requires a greens fee, and you never get stuck with a bad "tee time." It is designed to be enjoyed by people of all ages, male and female, regardless of economic status.

Where is the proposed Location

I have submitted a map of Tam O Shanter park with the proposed course area shaded. Some of parts of the course approach the sports fields but we intend to have the players throw away from the fields to avoid discs getting in the way of other park users.

Who will build and maintain course

We want this course to be up to the standard of the Professional Disc Golf Association. So we are prepared to purchase and install 9 PDGA approved baskets. The installation of "holes" will involve digging holes and setting the baskets in cement To install the tees we will dig out a 5 by 12 foot area and fill it with bark chips. I included a picture of both a tee and hole to help you visualize what the finished product will look like. We do not want to this project to make more work for the Parks Department so we are prepared to weed-eat around the baskets and maintain the bark chips in tees.

What are our goals for the Project.

Our number one goal for this project is to provide a fun, free and healthy activity for people. Three generations of our family owned business have grown up in the area and we would like to make a lasting improvement to the community. This project does require a significant investment of time and money so we would like some recognition for it. We would like to name the course after our company and be able to host a yearly tournament on the course.



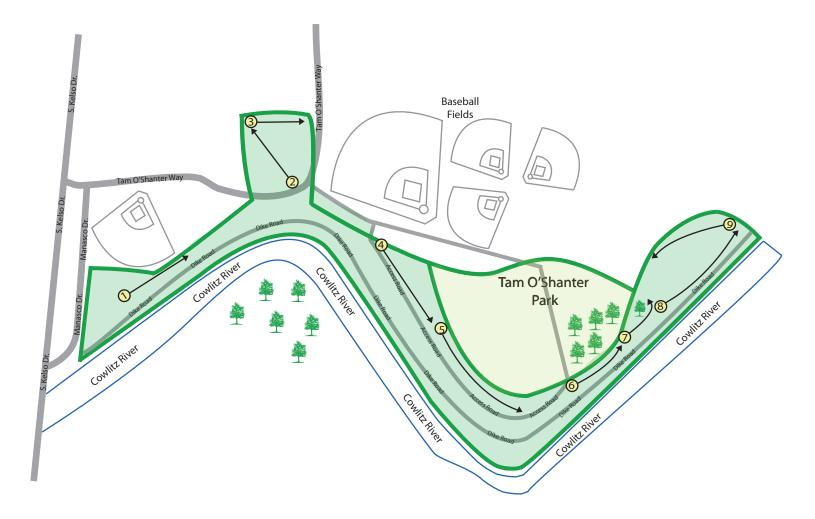
PDGA and Disc Golf Demographics

These indicators which highlight the growth of disc golf are taken from the PDGA database, the on-line Course Directory at www.pdga.com, and periodic PDGA membership surveys.

Disc Golf:				Disc Golf Cours	es:		
Persons who ha	ave played dis	c golf: est.	8-12 million	1975	1	2006	2,197
Regular Players			st. 1 million +	1980	60	2007	2,515
				1985	250	2008	2,748
PDGA Memb	ers:			1990	350	2009	3,082
Total Member		: 56,47	73	1995	560	2010	3,276
Status:	Pro 22% A		or 5%	2000	1,145	2010	3,485
Sex:	Male 93%		01 0 70	2005	1,973	2012	3,762
OCX.				2000	1,070	2012	0,702
Age:		Household Inc	ome (US\$):	Courses by Countr	v:	2012	2011
0-9	<1%	< \$20,000	10%	USA	,	3,180	2,982
10-19	4.3%	\$20-\$30,000	10%	Scandinavia		229	218
20-29	25.9%	\$30-\$40,000	12%	Rest of Europe		116	102
30-39	33.8%	\$40-\$50,000	11%	Canada		112	103
40-49	19.1%	\$50-\$75,000	19%	Japan		64	38
50-59	12.7%	\$75-\$100,000		Australia / New Ze	aland	39	27
60+	4.0%	\$100-\$250,00		Other Countries		22	15
		> \$250,000	1%	Total		3,762	3,485
Education:		,,				-, -	-,
Grade scho	ol	2%		Leading US States:			
High school		12%		State	Members	Courses	Events
Some colleg		33%		Texas	1,618	216	141
College grad		37%		California	1,368	172	79
Advanced d		15%		Michigan	989	140	86
				North Carolina	888	121	79
Current Memb	pers:			Illnois	641	175	70
1996	3,904	2007	11,943	Ohio	603	126	68
1998	5,017	2008	12,980	Flordia	568	85	38
2000	6,230	2009	14,326	Wisconsin	564	162	53
2002	7,638	2010	15,451	Colorado	508	95	23
2004	8,575	2011	16,609	Georgia	476	57	51
2006	11,302	2012	18,089	Minnesota	462	183	34
PDGA Tour:				PDGA Disc Golf	World Cha	mpionships	
Year	Events	Entrants	Pro Purse	Year	Pros	Amateurs	Juniors
2004	590	44,200	\$1,316,800	2004	332	499	80
2005	682	51,200	\$1,389,900	2005	301	316	63
2006	732	58,100	\$1,596,400	2006	299	480	65
2007	852	66,658	\$1,774,900	2007	312	461	69
2008	994	71,676	\$2,000,555	2008	311	430	52
2009	1,113	79,362	\$1,986,230	2009	327	518	77
2010	1,215	86,627	\$2,215,967	2010	307	428	76
2011	1,338	92,055	\$2,168,672	2011	432	400	44
2012	1,688	107,006	\$2,259,297	2012	390	620	86
	vebsite Ana	lytics: (Jan. 1 -	Dec. 31, 2012)	PDGA Media Sta		45.000	
Visits:		4,313,762		DiscGolfer Magazi	ne:	15,000+ subsci	
Unique Visitors	5:	1,193,016		E-Newsletter:		27,000+ subsc	
Pageviews:		19,817,139		Facebook:		18,846+ followe	
Pages/Visit		4.59		Twitter:		8,452+ follower	
Visit Duration:		00:05:40		YouTube:		262,872+ total	
% New Visits:		26.47%		Flickr:		176,586+ total	views
				* These numbers inc	rease daily (a	s of 1/29/13)	

Proposed Location of

THE THORSTENSON FAMILY DISC GOLF COURSE



SPONSORED BY



INTERSTATE PEST MANAGEMENT DISC GOLF COURSE- GPS COORDINATES

TEE

HOLE

1. Lat: 46.139515	1. Lat: 46.1387230
Long: -122.8856011	Long: -122.8892493
2. Lat: 46.1356011	2. Lat: 46.1384975
Long: -122.5342384	Long: -122.8886587
3. Lat: 46.139.1212	3. Lat: 46.1393946
Long: -122.8885162	Long: -122.8881125
4. Lat: 46.1400066	4. Lat: 46.1390781
Long: -122.8872711	Long: -122.8241038
5. Lat: 46.8230886	5. Lat: 46.1407279
Long: -122.5330130	Long: -122.8921736
6. Lat: 46.139.5880	6. Lat: 46.1387159
Long: -122.8925184	Long: -122.8920255
7. Lat: 46.1385377	7. Lat: 46.1379044
Long: -122.8919489	Long: -122.8909375
8. Lat: 46.1406291	8. Lat: 46.1408405
Long: -122.8439686	Long: -122.8945378
9. Lat: 46.1457609	9. Lat: 46.1394559
Long: -122.8782145	Long: -122.8887392

AGENDA SUMMARY SHEET Business of the City Council City of Kelso, Washington

SUBJECT TITLE:

Resolution to amend the current Six-Year Transportation Improvement Program (2013-2018)

PRESENTED BY:

Michael Kardas, P.E. Community Development Director/City Engineer Agenda Item:_____

Dept. of Origin: Community Dev/Engineering

For Agenda of: June 18, 2013

Cost of Item: <u>\$162,000</u>

City Manager: Steve Taylor

AGENDA ITEM ATTACHMENTS:

Resolution and Exhibit A

SUMMARY STATEMENT:

The Yew Street Reconstruction Project has been identified in the City's Capital Improvement Program since 2004. Project costs are estimated at \$1,200,000. The project has been difficult to fully fund. The design work has been completed on the project, however, no progress has been made to further the project for the last 2 years. As a result, the Federal Highway Administration has placed this project on the inactive list.

Currently there is a surplus of Federal Surface Transportation monies in the state. Uncommitted money may be available on August 1st for those projects ready to proceed on a first come first served basis. Construction documents are complete and this project could bid quickly. In order to be eligible to receive these funds, the project must be re-activated and placed once again into the City's six-year plan.

The \$162,000 cost shown is the City's obligation and is available from unspent funds in this year's overlay project.

<u>RECOMMENDED ACTION</u>:

Staff recommends adoption of the Resolution to amend the Six-Year Transportation Improvement Program (2013-2018).

RESOLUTION NO.

A RESOLUTION OF THE CITY OF KELSO, COWLITZ COUNTY, WASHINGTON, ADOPTING AN AMENDMENT TO THE SIX-YEAR TRANSPORTATION IMPROVEMENT PROGRAM FOR CONSTRUCTION OF STREET IMPROVEMENTS.

WHEREAS, on the 18th day of June, 2013, in the Council Chambers at City Hall in Kelso, Washington, a public hearing was held after due and legal notice, for the purpose of discussing an amendment the City's current Six Year Transportation Improvement Program from 2013 to 2018; now, therefore,

THE CITY COUNCIL OF THE CITY OF KELSO DO RESOLVE AS FOLLOWS:

The following named streets and the project improvements of the same, a detailed list of which is hereby attached, marked "Exhibit A," and by this reference incorporated herein in full, be and the same is hereby adopted as the ensuing Six Year Transportation Improvement Program from 2013 to 2018 for improvement of arterial streets.

ADOPTED by the City Council and SIGNED by the Mayor this _____ day of _____, 2013.

MAYOR

ATTEST/AUTHENTICATION:

CITY CLERK

APPROVED AS TO FORM:

CITY ATTORNEY



Six Year Transportation Improvement Program From 2013 to 2018

Agency: Kelso

County: Cowlitz

MPO/RTPO: CWCG

Y Inside

N Outside

Functional Class		A. PIN/Project No. C. Project Title D. Road Name or Number E. Begin & End Termini F. Project Description	B. STIP ID G. Structure ID	Hearing	Adopted	Amendment	Resolution No.	Improvement Type	Utility Codes	Total Length	Environmental Type	RW Required
17	1	/ 6822(001)	WA-03268					04	РТ	0.050	CE	No
		Yew Street Reconstruction Phase I										
		Yew Street										
		S. Pacific Ave to 7th Ave										
		Rehabilitate sidewalk, storm system and 2 lane roadway. Prior \$276,400										

Funding									
Status	Phase	Phase Start Year (YYYY)	Federal Fund Code	Federal Funds	State Fund Code	State Funds	Local Funds	Total Funds	
S	CN	2013	STP(E)	37,000		0	0	37,000	
S	CN	2015	STP(U)	594,328		0	167,000	761,328	
S	CN	2016	STP(U)	605,672		0	0	605,672	
	Totals			1,237,000		0	167,000	1,404,000	

Expenditure Schedule									
Phase	1st	2nd	3rd	4th	5th & 6th				
CN	371,065	0	0	0	0				
Totals	371,065	0	0	0	0				

	Federal Funds	State Funds	Local Funds	Total Funds
Grand Totals for Kelso	1,237,000	0	167,000	1,404,000

AGENDA SUMMARY SHEET Business of the City Council City of Kelso, Washington

SUBJECT TITLE:

Ordinance, 2nd Reading – Amending portions of the zoning ordinance, Title 17, Chapters 17.08 Definitions and 17.15 Permitted, Administrative and Conditional Uses.

PRESENTED BY:

Nancy Malone, Planning Manager

Agenda Item:_____

Dept. of Origin: Community Development

For Agenda of: June 18, 2013

Cost of Item: N/A

City Manager: <u>Steve Taylor</u>

AGENDA ITEM ATTACHMENTS:

Ordinance Attachment A – 17.08 Definitions – strikeout version Attachment B – 17.15 Permitted, Administrative and Conditional Uses – strikeout version

SUMMARY STATEMENT:

Staff assessment of Kelso Municipal Code, Title 17 determined Chapters 17.08 Definitions and 17.15 Permitted, Administrative and Conditional Uses has numerous internal inconsistencies, omissions and contridictions.

The proposed revisions clarify and add certain terms and definitions for easier use and understanding within the code. It was also determined the necessity for additions, clarifications and revisions for certain applicable requirements regarding permitted, administrative and conditional land uses for residential commercial and industrial zones.

A public hearing was held at the May 14, 2013 Planning Commission meeting and the commission moved to accept the proposed text ammendents as recommended by staff.

<u>RECOMMENDED ACTION</u>:

Staff recommends council to make a motion adopting the proposed revisions on second reading.



Proposed Kelso Municipal Code Title 17 Text Amendments

City of Kelso Council Meeting June 18, 2013

Presented by: Nancy Malone, Community Development Planning Manager

Reasons for Action

- On February 6, 2013, the City of Kelso submitted an application for a Zoning Text Amendment as a result of the annual review.
- As part of the evaluation process the zoning text in several instances was found to be vague and inconsistent with the purpose and intent outlined within the City's comprehensive plan.
- Certain text, as a result of that analysis, is being brought forward for amendment for more consistent development.

Staff Action

- February 6, 2013: City of Kelso submitted application
- February 11, 2013: Notice of Application, Environmental Review
 - Published in The Daily News February 13, 2013
- March 29, 2013: SEPA Determination of Non-significance Issued
 - Published in The Daily News April 4, 2013
- May 14, 2013: Planning Commission Public Hearing
 - Published in The Daily News May 3, 2013
- June 4, 2013: Council Meeting
 - Proposed Ordinance 1st reading

Kelso Planning Commission Process/Recommendations

- March 12, 2013 Meeting/Study Session
 - KMC 17.08 and KMC 17.15 Motion to adopt. Motion carried, all in favor.
- April 9, 2013 Meeting/Study Session
 - KMC 17.08 and KMC 17.15 Motion for clarification on questions posed and review again. Motion carried, all in favor.

May 14, 2013 Meeting

- Public Hearing
- KMC 17.08 and KMC 17.15 Motion to approve changes. Motion carried, all in favor.



Title 17.08 Definitions

The proposed revisions clarify and add certain terms and definitions to provide ease of use and consistency throughout the municipal code.

- Subsections were eliminated. Definitions are listed in alphabetical order.
- Certain uses listed in the Allowable Land Use Table 17.15 were not defined.
- Sign definitions with subcategories for each sign type.

Title 17.15 Permitted, Administrative and Conditional Uses

- New uses were identified and added as allowed uses within the Residential, Commercial and Industrial zoning districts.
- It was determined most uses currently not allowed within the Commercial Town Center zone along South Pacific Avenue from Oak Street south to Ash Street are suitable as an allowed use on the first floor within this four block are on South Pacific Avenue
- The Temporary Use section has been updated to address the following for a consistent review process:
 - Various types of listed uses
 - Reviewing authority
 - Conditions and requirements

Proposed Revisions Kelso Municipal Code Title 17

Title 17.15 Permitted, Administrative and Conditional Uses

17.15.020 Land Use Table.

The following Table 17.15 indicates those uses which may be permitted through Type I, II or III review in the various zoning districts defined in this title. In addition to Table 17.15, reference to the individual zoning districts and, where indicated, the regulatory notes of Section 17.15.030 (footnotes) and definitions of Chapter 17.08, is necessary in order to determine if any specific requirements apply to the listed use.

- A. <u>If no symbol appears in the box at the intersection of the column and row, the land use is not allowed in that district.</u>
- B. <u>Use classifications are listed on the vertical axis and City of Kelso zoning districts are shown on the horizontal access.</u>
- C. If a number appears next to the review classification symbol at the intersection of the column and row than that use is subject to special standards listed as footnotes following Table 17.15 in Section17.15.030.
- D. If a letter appears adjacent to the use classification that land use is subject to performance standards listed in Section 17.15.040. These standards are in addition to other applicable standards of the Kelso Municipal Code.

Table 17.15							1			· · · · · · · · · · · · · · · · · · ·
Table 17.15 Allowable Land Uses	Residential Single-Family	Res <u>idential</u> . Multi-family	Open Space	Commercial - Town Center	Commercial - West Kelso	Commercial Neighborhood Service Center	Commercial Specialty Retail & Services	Commercial - Major Retail	<u>Industiral</u> Light Manufacturing	<u>Industrial</u> General Manufacturing
	RSF	RMF	OPN	СТС	СWК	CNH	CSR	CMR	ILM	IGM
RESIDENTIAL										
Single-family Residence (A)(<u>NL</u>)	Ι	I 1		I 1	I 1	I 1	I 1	I 1		
Duplex (<u>NL</u>)	I 2	I 3		Ι	Ι					
Multiple-family dwellings, including rooming & boarding houses, triplexes, 4 plexes, condominiums, apartment houses and apartment courts Family Home Services* (C)Day Care Family home*	I	I		I 4	I 4	I 4	I 4	I 4		
Group Care Facility, Large* (D)Day Care Mini- center*	1	I								
Day Care-Adult*	Π	Π								
Adult Family home	II	II		<u>I</u> 1	\underline{I}_1	\underline{I}_1	\underline{I}_1	\underline{I}_1		
Expansion and/or reconstruction of a residence	Ι	Ι	III							
Mobile Home Parks & Subdivisions (B)		II								
Livestock* (<u>R</u> T)	I16									
Accessory Apartment* ($\Psi \underline{T}$)	II									
Temp Mfg Home for Aged Relative ($\frac{WU}{U}$)	II									
	RSF	RMF	OPN	СТС	CWK	CNH	CSR	CMR	ILM	IGM
AMUSEMENT AND RECREATION								-		-
Recreation Facilities, Active*	П	Π	III <u>18</u>	I 5	Ι	Ι	Ι	Ι	Π	II
Recreation Facilities, Passive*	Ι	Ι	Ι							
Fitness Centers/Sports Clubs				II- s	Ŧ	<mark>I∕-II</mark> 7	Ŧ	Ŧ	Ħ	
Participant sports and recreation-indoor				III 5	Ι	I / II7	Ι	Ι	II	
Participant sports and recreation-outdoor			III <u>18</u>		II		II	Ι		
Trails			Ι							
Wildlife and Nature Preserves			Ι							
				~~~~~	~~~~~		~~~	~~~~		
	<u>RSF</u>	<u>RMF</u>	<u>OPN</u>	<u>CTC</u>	<u>CWK</u>	<u>CNH</u>	<u>CSR</u>	<u>CMR</u>	<u>ILM</u>	<u>IGM</u>
COMMUNITY SERVICES					1				[	
Art Galleries, Non-commercial	II	II								
Auditoriums, clubhouses, meeting halls				<u>₩</u> <u></u> 1 <u></u> 55	I		I	I		
Community Centers & Recreation Facilities	II	II		<u>II</u> 5₽s	I	I	I	I	I u	I
Educational, cultural, or governmental	II	II		<u>II</u> <del>I</del>	I	<u>III</u>	I	I	II	Ι
Health Care Facilities* Clinics walk in*	III	III		<u>II</u> I	I	I7	I	I		
<u>Clinics walk in*</u> Hospital	III	ш		<u>II</u>	<u>II</u>	<u> </u>	<u>1</u>	<u>1</u>		
<u>Hospitai</u> Marinas, boardwalks, public piers	<u> </u>	III		Ι	Ι	<u>III</u>	Ι	Ι		
Museums	III	III		I	I		1	1		
Muscullis	111	111	I	11	11					

#### **Table 17.15**

Assisted Living Home*	Π	III				Π				
Post Office				Ι						
Religious Facilities	II <del>II</del>	IIH		<u>II</u> 5 <del>II</del> 5	<u>II</u> I	<u>II</u> <u>+</u> 7	II <del>I</del>	IIH	II <del>II</del>	II <del>I</del>
Social and fraternal clubs and lodges	_	II6			II					
Group Home*	Ш	II								
State Licensed Child Day Care CenterHalfway					_	_	_	_	_	
House*	II	II		<u>II</u> 5 ^{H₅}	I T	I T	I T	I T	I T	Ŧ
Family Day Care Homes*Day Care Center*	<u>II</u> I	<u>II</u> I		<u>I</u> 5 <del>I</del> -5	<u>II</u> I	<u>II</u>	II	<u>II</u>	II	
Child Day Care Centers*Transitional Housing*	II	II	ODV	<u>II</u> 5- <del>II</del> 5	<u>+</u>		- H	H	H H M	I I I I I I I I I I I I I I I I I I I
	RSF	RMF	OPN	CTC	CWK	CNH	CSR	CMR	ILM	IGM
MANUFACTURING										
Agriculture* including agricultural processing									II	Ι
Fabrication, manufacture, assembly, processing, packaging, repair, servicing of goods.									<b>I</b> 9	<b>I</b> 9
Any principally permitted use whose operations are predominantly out-of-doors rather than completely enclosed within a building									Π	Ι
Aquaculture			II							
Commercial Indoor Storage									Ι	Ι
Commercial moving and freight terminals									II	Ι
Computer and electronic equipment and products									Ι	Ι
Food Products									Ι	Ι
Furniture and Fixtures									Ι	Ι
Junk or Salvage Yards										Ι
Laboratories for scientific research, testing and experimental development that can be performed with minimal adverse impact on, and pose no special hazard to, the environment and the community									Ι	Ι
Mechanical, automotive, trucking, agricultural/forestry and contractors' or builders' equipment and supplies									Ι	Ι
Marine oriented commercial and industrial activities.									<b>II</b> 10	<b>II</b> 10
Micro Brewery*				<u>II</u> 5,7			II	II	<u>II</u>	<u>II</u>
	RSF	RMF	<del>OPN</del>	CTC	<del>CWK</del>	<b>CNH</b>	<b>CSR</b>	CMR	<b>ILM</b>	IGM
Printing and Publishing									Ι	Ι
Recycling centers						II	II		Ι	Ι
Sales of items manufactured on-site									II	II
<u>Skating rink - indoor</u>								<u>II</u>	III	III
Vehicle towing and storage services									<u>II</u>	<u>II</u>
Vocational Schools									Ι	Ι
Winery/brewery									Ι	Ι
Wood Products									Ι	Ι
	RSF	RMF	OPN	CTC	CWK	CNH	CSR	CMR	ILM	IGM
RETAIL TRADE AND SERVICE	1	1	[		1	1	[	1		
Automobile sales—new or used					I		I	Ι	II	
Bed and Breakfast*	II	II		II1	Ι	Ι	Ι	Ι		
Brew/Pub				I	Ī	Ī	Ī	Ī		
Cart vendors				Ι	II					

	RSF	RMF	<b>OPN</b>	CTC	<b>CWK</b>	<u>CNH</u>	CSR	CMR	ILM	IGM
Cemeteries, Mausoleums and Columbaria	III	III								
Convenience stores including gasoline sales and/or a car wash facility					II	II	Ι			
Crematorium	III	III								
Entertainment (e.g., theaters, video game arcades, etc., except adult motion picture theaters and other uses as described in Chapter 17.70, Sexually Oriented Business (SOB) Overlay Zone) (O)				<b>I</b> 7	Ι	Ш	Ι	Ι		
Fitness Center/Sports Club				II	<u>II</u>	<u>II</u>	Ī	Ī	<u>II</u>	
Formula take-out food restaurant with drive- through					Ι		Ι	Ι		
Formula take-out food restaurant <b>without</b> drive- through				I7	Ι		Ι	Ι		
Hotels, Motels, Inns*				I7	Ι		Ι	Ι		
Home Occupation, Major* (G, H)	П	Π								
Home Occupation, Minor* (F, H)	Ι	Ι								
Kennels* ( $\underline{X}\underline{V}$ )					II		II	II	II	
Minor Vessel Repair Shop						Ι	Ι		Ι	Ι
Mixed Commercial/Residential		III		I4,7	<b>I</b> 4	<b>I</b> 4	<b>I</b> 4	I4		
Mortuaries, Funeral Homes and Funeral Chapels	Ш	III		<u>II_{5,7}</u>	Ш		Ш			
Personal and professional services*				<u>I5,7</u> I5,7	Ι	Ι	Ι	Ι		
Pet Shop*				Ī	Ī	Ī	Ī	Ī		
Professional Offices-(K)		III		<u>I5,7I7</u>	Ι	Ι	Ι	Ι	II8	I8
Restaurants				<b>I</b> 7	Ι		Ι	Ι	<b>H</b> 11	II11
Retail sales and services <b>with</b> drive-through businesses* (I)					Ι		Ι	Ι	II	
Retail sales and services <b>without</b> drive-through businesses				I7,12	Ι	I7	Ι	Ι		
Retail Sales & Services with screened outdoor storage				<u>₩5,7</u> <u>Ⅲ</u> 5	II		II	II	Ι	Ι
Second Hand/ <u>Consignment</u> -Retail Stores (J)				I7,12	Ι	I7	Ι	Ι		
Sexually Oriented Business* (E)										
Small engine repair				Ŧ	T	Ι	I	T	I	
Taverns         Uses which service the automobile (e.g., gasoline service station, car wash, minor/major				I7	I II	<b>I</b> 13	I	I	Ι	
vehicle repair shops)						т		11		
Veterinarian clinics* ( $\underline{XV}$ ) Caretaker Residence ( $\underline{MK}$ )						I7	II	II	т	Ι
	Le	Le	Le	Lo	La	Le	Le	La	I	
Temporary Uses (US) Wholesale Sales with Limited Retail Sales	I17	I17	I17	I18	<b>I</b> 17	<b>I</b> 17	I17	I17	I17	I17
wholesale Sales with Limited Retail Sales	RSF	RMF	OPN	СТС	СWК	CNH	II CSR	IICMR	ILM	IGM
TRANSPORTATION										
Park and ride lots*					II	II	Ι	II		
Park and ride lots, Shared Use*	П	Π							II	Ι
Parking as principal use				П	Ι		Ι	Ι	II	Ι
Transit Facilities				<b>I</b> 14						

1	1	1	1	1	1	1	1	1	1	
	<u>RSF</u>	<u>RMF</u>	<u>OPN</u>	<u>CTC</u>	<u>CWK</u>	<u>CNH</u>	<u>CSR</u>	<u>CMR</u>	ILM	<u>IGM</u>
UTILITIES										
Public and private utility buildings and structures (L)	Π	Π	II	Π	Π	Π	Π	II	Π	Π
Communication Antennas, Cat 1 (PN)	Ι	Ι	Ι	Ι	Ι	Ι	Ι	Ι	Ι	Ι
Communication Antennas, Cat 2 (QO)	II		II	Ι	Ι	Ι	Ι	Ι	Ι	Ι
Communication Antennas, Cat 3 (RP)			II		II		II	II	Ι	Ι
Communication Towers and Monopoles (QS)			<b>II</b> 19		<b>II</b> 19		<b>II</b> 19	II 19	II 19	II 19
	<u>RSF</u>	<u>RMF</u>	<u>OPN</u>	<u>CTC</u>	<u>CWK</u>	<u>CNH</u>	<u>CSR</u>	<u>CMR</u>	ILM	IGM
WHOLESALE TRADE-STORAGE										
Self-service storage facilities; provided, that no outside storage is visible from adjoining properties and public rights-of-way						III				
Warehousing (wholesale, bulk retail and trade)								III		

I = Type I Permitted Use

II = Type II Administrative Use

III = Type III Conditional Use

* = Defined Term

Letters and numbers refer to footnotes and regulatory notes within sections 17.15.030 and 17.15.040.

#### Table 17.15.030 Footnotes

The following numbers correspond to the numbers identified at the intersection of land use and use district lines in Table 17.15.

- 1. Only existing residential uses are permitted. Standards applicable to the RSF-5 zoning district shall apply to such single-family dwellings.
- 2. Only existing duplex dwelling units are permitted.
- 3. Only one duplex unit allowed per legal parcel.
- 4. Commercial/residential mixed use developments; provided, that the residential units are located above the ground floor.
- 5. Not permitted on the ground floor on Pacific Avenue South between Oak and Maple Street.
- 5. Not permitted on the ground floor on Pacific Ave., South between Oak and Maple Streets.
- 6. Social and fraternal clubs and lodges the principal activity of which is a service customarily carried on as a business is not permitted.
- 7. Building footprints not exceeding five thousand square feet are permitted; provided, that facilities shall screen all outdoor storage except for outdoor storage for agricultural produce sales, or landscaping retail sales. Buildings of a footprint greater than five thousand square feet, but less than ten thousand square feet may be allowed through administrative review.
- 8. Use is limited to a shared-use in the same structure as a permitted use.
- 9. Such goods or products include:
  - a. Mechanical, automotive, marine, trucking, agricultural/forestry and contractors' or builders' equipment and supplies
  - b. Winery/brewery
  - c. Printing and publishing
  - d. Wood products
  - e. Furniture and fixtures
  - f. Computer and electronic equipment and products
  - g. Food products
- 10. Water dependent uses shall be confined to the designated Shoreline areas.

- 11. Food service is allowed as an administrative use for the convenience of employees and clearly subordinate to the primary use of the property. In reviewing the administrative use application for a food service use, the following standards shall apply:
  - a. The use is limited in size so that it functions as a service intended for the convenience of employees;
  - b. The use is located in the interior of the site and is fully screened from public streets;
  - c. No additional parking shall be allowed;
  - d. No additional signage is authorized;
- 12. In the Downtown Design Overlay District (DDO), retail use up to five-thousand-square-foot building footprint is permitted and between five-thousand-square-foot and fifteen-thousand-square-foot building footprint per building may be permitted through administrative review.
- 13. Use is restricted to minor auto repair services (lubrication and oil change, tune up). Any vehicles remaining on site for more than seventy-two hours shall be screened in accordance with outdoor storage development standards.
- 14. All public transportation stations shall be located at the city of Kelso multi-modal transportation facility.
- 15. Limited to no more than one sale for each quarter of the year and no sales event shall last more than two consecutive days.
- 16. Allowed in the RSF-15 zone only.
- 17. Requires a Temporary Use permit.
- 18. Active recreation facilities shall only be considered for location in designated city parks as listed in the adopted Park Plan.
- 19. Height up to a maximum 75', depending on coverage objectives.

#### 17.15.040 Regulatory Notes

The following regulatory notes apply to the corresponding uses listed in Table 17.15:

- A. Single-family dwellings shall be constructed consistent with the following standards:
  - 1. Only one dwelling unit allowed per legal parcel.
  - 2. Shall have a width of not less than 14 feet at the narrowest point of the first story (excluding architecturally designed entrance ways);
  - 3. Trailers, recreational vehicles or tents may not be used for human habitation or dwelling purposes
  - 4. Attached garages shall be placed in the rear of the lot if at all possible.
- B. Mobile Home Parks and Subdivisions are subject to following standards.
  - 1. The minimum site requirements for expansion of existing and proposed mobile home subdivisions are as follows:
    - a. Minimum zoning area: Three acres;
    - b. Density: As determined by the underlying zoning density requirement;
  - 2. No building or structure in a mobile home park or subdivision shall exceed the building height restrictions set forth for single-family residential dwelling units.
  - 3. Every mobile home park and subdivision locating within the city shall be connected to city sanitary sewers. This standard applies to any expansion of existing parks or subdivisions and to all proposed mobile home parks and subdivisions.
  - 4. Every mobile home park and subdivision, and/or expansion of the same, locating within the city shall be connected to the city water supply system.
  - 5. Every mobile home park and subdivision, and/or expansion of the same, locating within the city shall supply the necessary public power utilities to each and every unit proposed therein. Such utilities shall be placed underground except in those situations where this could be proven to be dangerous to humans and animals.

Staff recommends council adopt the proposed revisions of Title 17, Chapters 17.08 Definitions and 17.15 Permitted, Administrative and Conditional Uses.

### Ordinance 2nd Reading

City of Kelso Council Meeting June 18, 2013



#### ORDINANCE NO.

#### AN ORDINANCE OF THE CITY OF KELSO AMENDING PORTIONS OF THE ZONING ORDINANCE, TITLE 17, CHAPTERS 17.08 DEFINITIONS AND 17.15 PERMITTED, ADMINISTRATIVE AND CONDITIONAL USES, TO PROVIDE FOR NEW DEFINITIONS, ELIMINATE INCONSISTENCIES AND OMMISSIONS, REFORMAT FOR EASIER UNDERSTANDING AND TO ALLOW FOR CERTAIN NEW PROVISIONS MORE PARTICULARLY DESCRIBED HEREIN.

WHEREAS, an assessment of Title 17, Chapter 17.08 Definitions and 17.15 Permitted, Administrative and Conditional Uses of the Kelso Municipal Code determined that there currently exists numerous internal inconsistencies, omissions and contradictions; and

WHEREAS, the assessment determined that certain terms contained in Title 17 are not currently defined; and

WHEREAS, the assessment further determined the necessity for additions, clarifications and revisions for certain applicable requirements regarding permitted, administrative and conditional land uses for residential, commercial and industrial zones; and

WHEREAS, on February 7, 2013, the Kelso Community Development Department made recommendations for certain text amendments to Title 17; and

WHEREAS, on May 14, 2013, the Kelso Planning Commission held a duly advertised open record public hearing to hear testimony on the proposed text amendments; and

WHEREAS, the Kelso Planning Commission having carefully considered the justifications and recommendations of city staff as well as written and oral testimony in its deliberations, moved to accept each of the proposed amendments; now therefore,

#### THE CITY COUNCIL OF THE CITY OF KELSO DO ORDAIN AS FOLLOWS:

<u>SECTION 1</u>. That the City of Kelso Zoning Ordinance, Title 17, is hereby revised as outlined in "Attachment A" for Chapter 17.08 Definitions and "Attachment B" for 17.15 Permitted, Administrative and Conditional Uses.

**SECTION 2**. This ordinance shall be in full force and effect five days after its passage and publication of summary as required by law.

ADOPTED by the City Council and SIGNED by the mayor this _____ day of _____, 2013.

MAYOR

ATTEST/AUTHENTICATION:

CITY CLERK

APPROVED AS TO FORM:

CITY ATTORNEY

Published:

#### ATTACHMENT A

### Chapter 17.08 DEFINITIONS

#### Sections:

17.08.010 Purpose. 17.08.020 "A" Ddefinitions. 17.08.030 "B" definitions. 17.08.040 "C" definitions. 17.08.050 "D" definitions. 17.08.060 "E" definitions. 17.08.070 "F" definitions. 17.08.080 "G" definitions. 17.08.090 "H" definitions. 17.08.100 "I" definitions. 17.08.110 "J" definitions. 17.08.120 "K" definitions. 17.08.130 "L" definitions. 17.08.140 "M" definitions. 17.08.150 "N" definitions. 17.08.160 "O" definitions. 17.08.170 "P" definitions. 17.08.180 "Q" definitions. 17.08.190 "R" definitions. 17.08.200 "S" definitions. 17.08.210 "T" definitions. 17.08.220 "U" definitions. 17.08.230 "V" definitions. 17.08.240 "W" definitions. 17.08.250 "X" definitions. 17.08.260 "Y" definitions. 17.08.270 "Z" definitions.

#### 17.08.010 Purpose.

For the purpose of this title, certain words and terms used herein, or which may be used, are defined below. Words not defined shall be known by their common meaning unless the context clearly indicates otherwise. (Ord. 3745 § 1 (Att. A), 2011; Ord. 3699 § 1 (Att. B), 2009; Ord. 3508 § 6, 2003; Ord. 3075 § 2.1, 1987)

#### 17.08.020 <u>"A" D</u>definitions.

"Accessory building or structure" means a subordinate building or structure that is incidental to the principal structure on the same lot. Accessory dwelling units are not considered accessory buildings or structures.

"Accessory dwelling unit" means separate living quarters contained within or detached from a singlefamily dwelling on a single lot, containing eight hundred square feet of floor area or less, excluding any garage area or accessory buildings and sharing a single driveway with the primary dwelling; provided, no recreational vehicle shall be an accessory dwelling unit.

"Accessory use, building or structure" means a building, part of a building or structure, or a use which is subordinate to the operation or enjoyment of a lawful use and the use of which is incidental to that of the main building, structure or use on the same lot.

"Administrative official" means the duly appointed city of Kelso community development director or the director's designee.

"Administrative uses" means those uses set forth and defined in the text and tables of this title and are generally thought to be compatible throughout the district. However, there may be some instances where such a use may be incompatible and site plan review by the administrative official and the opportunity for public comment is required in order to ensure compatibility with the intent and character of the district.

"Adult day care home" means a regular family abode of a person or persons providing personal care or special care for less than twenty-four hours to more than one but not more than six adults who are not related by blood or marriage to the person(s) providing the services.

"Adult family home" means a residential home in which a person or persons provide personal care, special care, room, and board to more than one but not more than six adults who are not related by blood or marriage to the person or persons providing the services <u>and are licensed by the Washington State</u> <u>Department of Social and Health Services</u>.

"Agriculture" means all forms of crop-related activities, such as growing crops and processing crops as part of a farm, and animal husbandry, using best management practices. Incidental vegetable gardening, landscaping and keeping common pets are not defined as agriculture.

<u>"Alcoholism/substance abuse treatment facility" means a private place or establishment, other than a</u> <u>hospital, licensed by the state and operated primarily for the inpatient treatment of alcoholism and other</u> <u>substance abuse problems. May include outpatient treatment.</u>

"Alley" means a public thoroughfare or way having a width of not more than twenty feet that affords only a secondary means of access to abutting property and is not intended for general traffic circulation.

"Alteration(s)" means any change, addition or modification in construction or occupancy of a building, or any change, addition or modification to a site.

"Antique shop" means an establishment engaged in the sale of collectibles, relics or objects of an earlier period than the present.

"Apartment" means a dwelling unit in an apartment house as defined in this chapter.

"Apartment house" means a building containing five or more family dwelling units each of which, though independent of each other, is provided with joint services such as central heat, common hallways, common entrance or entrances to the building, janitor services, refuse disposal and similar services.

"Assisted living home" means any group residential program that provides personal care and support services to people who need help with daily living activities as a result of physical or cognitive disability. Assisted living communities usually offer help with bathing, dressing, meals and housekeeping. The amount of help provided depends on individual needs. establishment operated for the purpose of providing a range of domiciliary care for a group of persons who by reason of age are either unable to or choose not to provide such care for themselves and who are not in need of medical or nursing treatment except in the case of temporary illness.

"Attached structure" means any structure that is attached to another structure by a common wall, by a roof, or by structural connections that allow pedestrian access to both structures. For example, decks or stairways are attached structures when they are connected to another structure. A garage may be attached to another structure by sharing a wall or by a breezeway. Structures connected by an "I" beam or similar connections are not considered attached.

"Auto repair services" means the servicing of automobiles not owned by the property owner, for a fee, including mechanical servicing and body work. Auto repair services must take place within a building.

"Auto wrecking yard" means an area where the dismantling or wrecking of used motor vehicles or trailers, or the storage, sale or dumping of dismantled or wrecked vehicles or their parts, exists. (Ord. 3745 § 1 (Att. A), 2011; Ord. 3699 § 1 (Att. B), 2009; Ord. 3508 § 7, 2003)

#### 17.08.030 "B" definitions.

"Be"Bed and breakfast" means a lodging where five or fewer guest rooms are provided to guests by a resident operator for a fee by pre-arrangement on a daily or short-term, temporary basis. A breakfast and/or light snacks may be served to those renting rooms in the bed and breakfast. No cooking facilities are provided in the individual rooms.d and breakfast" means a detached single-family residence that is owner occupied and in which:

A. No more than five guest rooms are provided within the residence or within accessory buildings, for compensation, as overnight accommodations for transient visitors who remain no longer than two weeks in any one visit; and

B. Breakfast is customarily included in the charge for the room.

"Boarding house" means a building with not more than five guest rooms where lodging and meals are provided for compensation for not more than ten persons, but shall not include rest homes or convalescent homes.

"Boundary line adjustment" is the adjusting of boundary lines, between platted or nonplatted lots or both, which does not create any additional lot, tract, parcel, site, or division, nor create any lot, tract, parcel, site, or division which contains insufficient area and dimensions to meet minimum requirements for width and area for a building site and may be accomplished in nonconforming situations when the degree of nonconformity is not increased. Boundary line adjustments may combine two or more platted or nonplatted lots, or both, into one lot.

"Brewery" or "winery" means an establishment primarily engaged in the production and distribution of beer, ale, or other malt beverages, or wine, and which may include accessory uses such as a tasting room and retail sales of promotional products. This classification allows a brewery/winery to sell beer/wine at retail and/or act as wholesaler for beer/wine of its own production for off-site consumption with appropriate state licenses. The tasting room and retail area can be no larger than 750 square feet combined. One-day promotional events may be held on site up to four times per year. The development may include other uses such as a standard restaurant, bar or live entertainment as otherwise permitted in the zoning district.

"Brewpub" means a restaurant, tavern, bar or nightclub that manufactures up to 1,500 barrels of fermented malt beverages per year on premises for either consumption on-premises or by hand-capped or sealed containers in quantities up to one-half barrel or 15.5 gallons sold directly to the consumer. Wholesaling shall be permitted only as otherwise permitted in the zoning district. All aspects of production, service and sales of alcohol beverages must have the appropriate Washington State permits. A brewpub is not allowed in conjunction with a restaurant that has a drive-up facility.

"Buffer" means space, either landscaped or existing or natural vegetation, intended to reduce the impact of undesirable sights, sounds, or odors; provided, that an area that was logged or clear cut within five years of submittal may not be acceptable as a buffer. Buffers protecting critical areas shall be as defined in Chapter <u>18.20</u>.

"Building" means any structure intended for support, shelter or enclosure of persons, animals, uses or property of any kind.

"Building height" means the vertical distance above grade to the highest point of the coping of a flat roof or to the deck line of a mansard roof or to the average height of the highest gable of a pitched or hipped roof. The height of a stepped or terraced building is the maximum height of any segment of the building. "Building line" means the perimeter of that portion of a building or structure nearest a property line but excluding open steps, terraces, cornices, decks less than thirty inches high, and other ornamental features projecting from the walls of the building or structure.

"Building, main" means the principal building on a lot or building site, designed or used to accommodate the primary use to which the premises are devoted; where a permissible use involves more than one structure designed or used for the primary purpose, as in the case of group houses, each such permissible building on one lot as defined by this title shall be construed as constituting a main building.

"Building official" means the person or persons or firm designated by the city to ensure compliance with appropriate municipal codes related to building permits, such as administration of the International Building Codes. (Ord. 3745 § 1 (Att. A), 2011; Ord. 3699 § 1 (Att. B), 2009; Ord. 3508 § 7, 2003)

#### 17.08.040 "C" definitions.

"Caliper" means a measurement of a tree's diameter, in particular deciduous trees. Caliper of a tree trunk shall be taken six inches above the ground up to and including four-inch caliper size, and twelve inches above the ground for larger tree sizes.

"Carport" means a covered shelter for one or more vehicles that is open on at least two sides.

<u>"Caretaker's dwelling" means a residence located on the premises with a main nonresidential use and</u> <u>occupied only by a caretaker or guard employed on the premises, and his or her family. For the purposed</u> <u>of this definition, dwelling includes apartment, quarters, cottages, facilities and unit.</u>

<u>"Child day care centers" means any preschool, day nursery, nursery school, child home-based day care</u> nursery or other building or promises regularly used for the day care of a group of thirteen or more children for periods of less than twenty-four hours, apart from their parents or guardians, governed by the state day care center licensing provisions and conducted in accordance with state requirements.

"Church" means an establishment, the principal purpose of which is religious worship, and for which the principal building or other structure contains the sanctuary or principal place of worship.

"Clinic" means a building or portion of a building in which health care services are provided for treatment of human or animal outpatients.

"Club/lodge" means any kind of group for members only and who meet for a specific purpose.

"Cluster development" means the arrangement or grouping of lots to increase densities on some portions of a property to preserve the remainder for open space or other amenities. "Community center" means a location where members of a community may gather for group activities, social support, public information, and other purposes. They may sometimes be open for the whole community or for a specialized group within the greater community.

"Conditional uses" means those uses set forth and defined in the text and tables of this title and are generally thought to be incompatible throughout the district. However, compatibility with other uses in the district may be achieved if uses are properly sited and designed. Conditional uses may be permitted by the hearings examiner when it is determined, after holding a public hearing, that difficulties related to compatibility and/or the provisions of public services have been adequately resolved.

<u>"Condominium" means two or more units where the interior space of which are individually owned; but</u> <u>the balance of the property (both land and/or building) is owned in common by the collective owners of</u> <u>the building.</u>

"Convalescent or nursing homes" means permitting nursing, dietary and other personal services to convalescents, invalids or other persons incapable of providing for their own care, but excluding cases of mental illness and cases of contagious or communicable disease and excluding surgery or primary treatments which are customarily provided in sanitariums or hospitals. See "health care facility."

"Covenant" means a private legal restriction or obligation in regard to the use of land contained in the deed to a property or otherwise formally recorded.

"Cultural institution" means a building used primarily for the production, presentation, or exhibition of cultural disciplines such as music, dance, theater, literature and the visual arts, or items of scientific interest. (Ord. 3745 § 1 (Att. A), 2011; Ord. 3699 § 1 (Att. B), 2009; Ord. 3568 § 1, 2005; Ord. 3508 § 7, 2003)

#### 17.08.050 "D" definitions.

"Day care facility" "Day care center" means a state licensed entity regularly providing care for thirteen or more children for periods of less than twenty-four hours. A day care center is not located in a private family residence unless the portion of the residence to which the children have access is used exclusively for the children during the hours the center is open or is separate from the usual guarters of the family.

Day Care, Family Home. "Family home day care" means an entity regularly providing care during part of the twenty-four hour day to six or fewer children in the family abode of the person(s) under whose direction the children are placed; or, a state licensed entity regularly providing care during part of the twenty-four hour day to between six and twelve children in the family abode of the person(s) under whose direction the children are placed.

Day Care, Mini-Center. "Mini-center day care" means a state licensed entity providing care during part of the twenty-four hour day period for twelve or fewer children in a facility other than the family

abode of the person or persons under whose direct care the children are placed, or for the care of seven through twelve children in the family abode of such person or persons.

means a building or structure in which an agency, person, or persons regularly provide child care for a group of children for periods of less than twenty-four hours per day.<u>"Child day care centers" means any</u> preschool, day nursery, nursery school, child home-based day care nursery or other building or premises regularly used for the day care of a group of thirteen or more children for periods of less than twenty-four hours, apart from their parents or guardians, governed by the state day care center licensing provisions and conducted in accordance with state requirements.

Child care facilities include family day care homes and child day care centers, as defined below:

<u>A. "Family day care home" means a state licensed child day care facility in the family residence of a state licensee providing regularly scheduled child day care for not more than twelve children in the family living quarters, including children who reside at the home.</u>

B. "Child day care centers" means any preschool, day nursery, nursery school, child home-based day care nursery or other building or premises regularly used for the day care of a group of thirteen or more children for periods of less than twenty-four hours, apart from their parents or guardians, governed by the state day care center licensing provisions and conducted in accordance with state requirements.

"Dedication" means the deliberate appropriation of land or improvements by the owner for any general or public use. Through a dedication, the owner reserves to himself no rights other than those compatible with the full exercise and enjoyment of the public uses to which the property has been devoted.

"Density" is a method of describing the intensity of development patterns typically measured in dwelling units per acre. Gross density includes the entire property, whereas net density refers to the land available for development (e.g., less roads and critical areas).

"Development" means the activity or purpose for which land or structures or a combination of land and structures are designed, arranged, occupied or maintained together with any associated site improvements. This definition includes the construction, erection, placement, movement or demolition of any structure or site improvement and any physical alteration to land itself including any clearing, grading, leveling, paving or excavation. Development also means any existing or proposed configuration of land, structures and site improvements, and the use thereof.

"Development rights" means the potential for the improvement of real property, measured in dwelling units or units of commercial or industrial space, existing because of the zoning classification of real property.

"Diameter breast height" means the diameter of a tree trunk measured at four feet above average grade.

"Domestic animal" means cats, dogs, rabbits and other small animals commonly kept as pets in the city.

"Drive-through business" means a business or portion of a business where customers may carry on business while seated in a motor vehicle. This definition shall include but not be limited to gas stations, car washes, and drive-in businesses and facilities such as restaurants or banks.

"Drought-resistant plants" means plant material that, once established, can survive with little or no water other than that from annual rainfall.

"Duplex" means a building that contains two primary dwelling units on one lot. The units must share a common wall or common floor/ceiling.

"Dwelling unit" means a building, or a portion of a building, that has independent living facilities including provisions for sleeping, cooking, and sanitation, and that is designed for residential occupancy by a group of people. Buildings with more than one set of cooking facilities are considered to contain multiple dwelling units or accessory dwelling units, unless the additional cooking facilities are clearly accessory to the primary use, such as an outdoor grill.

"Dwelling" or "dwelling unit" means a building or portion of a building designed exclusively for residential purposes.

"Dwelling, duplex" means a building containing two dwelling units under a common roof.

"Dwelling, multifamily" means a building arranged or designed to be occupied by more than four families, such as an apartment house or flat, but not including a trailer park. a building or portion of a building containing three or more dwelling units or more than one dwelling unit on one lot, not including accessory dwelling units.

"Dwelling, single-family" means a building <u>arranged or designed to be occupied by not more than one</u> <u>family.containing one dwelling unit.</u> (Ord. 3745 § 1 (Att. A), 2011; Ord. 3699 § 1 (Att. B), 2009; Ord. 3508 § 7, 2003)

#### 17.08.060 "E" definitions.

"Easement" means a private agreement between parties to allow the use of the real property of another for a specific purpose, such as access, utility lines, etc. An easement is itself a real property interest, but legal title to the underlying land is retained by the original owner for all other purposes.

"Education institution" means a school or educational or training institution that offers a program of college, professional, preparatory, high school, middle school, junior high school, elementary, or kindergarten instruction, or any combination thereof, or any other program of trade, technical or artistic instruction (excluding single-day programs of instruction), together with associated staff housing and/or conference facilities and other typical educational accessory uses.

A. "Private" education institutions are privately owned and operated.

B. "Public" education institutions are operated by the Kelso School District or any other public entity.

<u>"EIS" means an environmental impact statement prepared to Chapter 43.21C RCW and Chapter 197-10</u> WAC and any amendments thereof.

<u>"Emergency shelter" means congregate facilities providing housing to shelter families and individuals</u> offered on an emergency basis for a period not to exceed 90 days continuously. Shelters may offer meals, lodging and associated services on site, aimed at helping people move towards self-sufficiency.

"Entertainment facilities" includes but is not limited to movie theaters, arcades, recreation, bowling. Adult land uses and sexually oriented uses are not included.

"Establishment" means either of the following: (1) an institutional, business, commercial, or industrial activity that is the sole occupant of one or more buildings; (2) an institutional, business, commercial, or industrial activity that occupies a portion of a building that: (a) the activity is a logical and separate entity from the other activities within the building and not a department of the whole; and (b) the activity has either a separate entrance from the exterior of the building, or a separate entrance from a common and clearly defined entryway that has direct access to the exterior of the building.

"Equipment" means nonautomobile mechanisms including:

A. "Heavy equipment""Equipment – Heavy Duty" means self-powered, self-propelled or towed mechanical devices, equipment and vehicles of a nature customarily used for commercial purposes such as tandem axle trucks, graders, backhoes, tractor trailers, cranes and lifts but excluding automobiles, recreational vehicles and boats and their trailers.

B. "Light equipment": Equipment Light" means handheld mechanical devices of a nature typically used for landscaping or other nonindustrial scale activities.

C. "Mechanical equipment" Equipment Mechanical" means HVAC or other mechanisms that are fixed in a location for uses associated with structures.

"Equipment storage area" means a place where two or more items of heavy and/or light equipment are stored. (Ord. 3745 § 1 (Att. A), 2011; Ord. 3699 § 1 (Att. B), 2009; Ord. 3508 § 7, 2003)

#### 17.08.070 "F" definitions.

"Facade" means that exterior side of a building which faces, and is most nearly parallel to a public or private street (a building may have more than one facade). The facade shall include the entire building walls, including wall faces, parapets, fascia, windows, doors, canopies, and visible roof structures of one complete elevation. "Factory-built home" means any building designed to be used as a dwelling, that is constructed primarily in a factory in compliance with the standards of the International Building Code, does not contain a permanent chassis, and is transported to the site for assembly and installation on a permanent foundation. Such dwellings must have the insignia of approval of the Washington State Department of Labor and Industries, in accordance with Chapter 43.22 RCW.

"Family" means an individual, or two or more persons related by blood, marriage or adoption, or a group of not more than six persons, excluding servants, who are not related by blood, marriage or adoption living together in a dwelling unit. For the purposes of this definition, persons with handicaps or otherwise protected by the Federal Fair Housing Act (42 USC 3601 et seq) shall not be counted as unrelated persons.

"Family home services" includes the following:

A. "Adult day care home" means a regular family abode of a person or persons providing personal care, or special care for less than twenty-four hours to more than one but not more than six adults who are not related by blood or marriage to the person(s) providing the services.

B. "Adult family home" means a regular family abode of a person or persons providing personal care, or special care, room and board to more than one but not more than six adults who are not related by blood or marriage to the person(s) providing the services.

C. "Family day care home" means a licensed child day care facility in the family residence of a state licensee providing regularly scheduled child day care for not more than twelve children in the family living quarters, including children who reside at the home.

**D.** "<u>F</u>Foster family home<u>-Foster</u>" means a dwelling unit in which foster care is provided on a twenty-fourhour basis for not more than six unrelated children, <u>or</u> expectant mothers <u>f</u>or persons with developmental disabilities in the family abode of the person or persons under whose direct care and supervision the child, expectant mother or disabled person is placed as part of the family, and the dwelling unit is governed by the state foster care home licensing provisions and conducted in accordance with state requirements.

E. "Group care facility, small" means a facility for handicapped, physically disabled or developmentally disabled or elderly adults needing assistance, or dependent or predelinquent children, plus house parents, providing facilities residentially oriented in a home-like environment directed to allow a degree of community participation and human dignity not provided in an institutional atmosphere for only six or less such persons, plus house parents. Does not include "halfway house" as defined.

<u>F. "Licensed boarding home, small" means any home or other institution however named which is</u> advertised, announced or maintained for the express or implied purpose of providing domiciliary assisted living services and enhanced adult residential care to three to six aged persons not related by blood or marriage. "Farmer's market" means an open-air temporary grouping of vendors in a common location, usually selling produce, freshly prepared foods, handmade crafts or other unique, agriculturally related goods.

"Final plat" is a map or representation of a subdivision (excluding a short subdivision), showing thereon the division of a tract or parcel of land into lots, blocks, streets and alleys or other divisions and dedications, meeting the requirements of the platting regulations of the city, and filed for record in the office of the auditor of Cowlitz County.

"Flag lot" means a lot of a panhandle configuration where the panhandle connects the main body of the lot to a road or street. A lot generally in the shape of a flag where access is typically by a narrow, private right-of-way or driveway.

"Floor area ratio" represents the gross floor area of all buildings or structures on a lot divided by the total <u>lot area.</u> means the total area of all floors within the exterior vertical walls of a building. If any room has a sloping ceiling, no portion of the room measuring less than five vertical feet from the finished floor to the finished ceiling shall be included in the computation of total area.

"Food vending cart" means a vending container equipped with wheels and used to serve food items, prepared remotely and stored within the cart for sale on a sidewalk to pedestrians. The cart may be outfitted to keep prepared food hot or cold.

"Footprint" means the area at the ground plane of a building, structure, or other element, bounded by the outside of the exterior walls and including stairs, porches, decks, upper story overhangs, canopies, and other appurtenances over three feet in height above the grade, except not including roof overhangs.

"Formula take-out food restaurant" means a restaurant or establishment that (1) is contractually required to offer standardized menus, ingredients and interior or exterior design, and (2) serves or delivers its food or beverages in disposable containers.

"Fourplex" means a building containing four dwelling units, designed for occupancy by not more than four families living independently from each other.

"Frontage" means that distance where a property line is common with a street right-of-way line.

"Funeral home," "funeral chapel" or "mortuary" means a facility designed for preparing human remains for burial or cremation and/or for holding services related to the burial of human remains. (Ord. 3745 § 1 (Att. A), 2011; Ord. 3699 § 1 (Att. B), 2009; Ord. 3508 § 7, 2003)

#### 17.08.080 "G" definitions.

"Garage" means an accessory building or an accessory portion of a primary building designed or used primarily for the shelter or storage of automobiles, boats and/or any other vehicles.

A. "Attached" means a garage that is structurally attached to the principal building on the lot.

B. "Detached" means a garage that is freestanding, not structurally attached to any other building on the lot.

"Garage/estate sale" means the sale of used household or personal goods on a residential parcel owned by the owner or occupant of the principal dwelling and/or other participants in the case of a multipleresidence sales event.

"Grade" (adjacent ground elevation) is the computed average of the lowest and the highest points of elevation of the original surface of the ground, or existing paving or sidewalk within the area between the building and property line, or, when the property line is more than five feet from the building, between the building and a line five feet from the building. On waterfront parcels as defined in the shoreline master program, the definition of grade from the shoreline master program shall be used (WAC 173-14-030(3)).

"Gross density" means the total number of dwelling units divided by the total project area, without subtracting areas devoted to open space, roadways, parks or similar public use and infrastructure areas.

"Group home" means an ADSA licensed adult family home or boarding home contracted and certified by ADSA to provide residential services and support to adults with developmental disabilities. "ADSA" means the aging and disability services administration, an administration within the Washington State Department of Social and Health Services.

"Group care facility, large" means a facility for more than six handicapped, physically disabled, or developmentally disabled adults, or dependent or predelinquent children, plus house parents, that provides residentially oriented facilities in a home-like environment directed to allow community participation in a noninstitutional atmosphere. See "family home services."

"Group care facility, small" means a facility for six or fewer handicapped, physically disabled, or developmentally disabled adults or dependent or predelinquent children, plus house parents, that provides residentially oriented facilities in a home-like environment directed to allow community participation in a noninstitutional atmosphere. Does not include "halfway house" as defined. (Ord. 3745 § 1 (Att. A), 2011; Ord. 3699 § 1 (Att. B), 2009; Ord. 3508 § 7, 2003)

#### 17.08.090 "H" definitions.

"Halfway house" means a home for juvenile delinquents, adult offenders, or those leaving correctional institutions providing residentially oriented facilities which allow rehabilitation or social adjustment for persons who are in need for supervision or assistance in becoming socially reoriented but not in need of institutional care. Such facility provides a reintroduction of residents into a normal community life by providing a stable living situation rather than incarceration or a reintroduction without home, job or social reinforcement.

"Hazardous waste" means and includes all dangerous and extremely hazardous waste as specified in RCW 70.105.010.

"Hazardous waste storage" means the holding of dangerous waste for a temporary period. Accumulation of hazardous waste is not storage as long as the accumulation is in compliance with applicable requirements of WAC 173-303-200 and 173-303-201.

"Hazardous waste treatment" means the physical, chemical, or biological processing of hazardous waste to make such wastes nonhazardous or less hazardous, safer for transport, amenable for energy or material resource recovery, amenable for storage or reduced in volume.

"Health care facility" includes the terms "alcoholism/substance abuse treatment facility," "hospice care," "hospital," "psychiatric hospital," "convalescent or nursing home," "ambulatory surgical facility," and "sanitarium_," which are further defined as follows:

A. "Alcoholism/substance abuse treatment facility" means a private place or establishment, other than a hospital, licensed by the state and operated primarily for the inpatient treatment of alcoholism and other substance abuse problems. May include outpatient treatment.

B. "Convalescent or nursing homes" means permitting nursing, dietary and other personal services to convalescents, invalids or other persons incapable of providing for their own care, but excluding cases of mental illness and cases of contagious or communicable disease and excluding surgery or primary treatments which are customarily provided in sanitariums or hospitals.

_C.- "Hospice care" means palliative care provided to a terminally ill person in a place of temporary or permanent residence that alleviates physical symptoms, including pain, as well as alleviating the emotional and spiritual discomfort associated with dying.

_D.- "Hospital" means an institution specializing in giving clinical, temporary, and emergency services of a medical or surgical nature to human patients and injured persons and licensed by state law to provide facilities and services in surgery and obstetrics and general medical practice.

"Home occupation" means an accessory use of a dwelling unit for gainful employment involving the manufacture, provision, or sale of goods and/or services.

A. "Major <u>"Home occupation – Major"</u> home occupations" includes any occupation which is clearly secondary to the main use of the premises as a dwelling place, and does not change the character thereof or have any exterior evidence of such secondary use (e.g., outward physical appearance, outdoor storage of materials, supplies or vehicles, noise, electrical interference, lighting, vibrations) other than signing as permitted in the zoning district in which it is situated. Major home occupations may be conducted within the dwelling unit, attached garage, or accessory structure, by members of a family residing in the dwelling, and nonresident individuals, when authorized;

B. "Minor home occupations" <u>"Home occupation – Minor"</u> are compatible with the neighborhoods in which they are located and cause no impact greater than that generally associated with a single residence. Bed and breakfast establishments that contain no more than two rooms shall be considered a minor home occupation.

"Hotel/motel/inn" means a building or group of buildings containing guest rooms, where, for compensation, lodging is provided for transient visitors. Hotels, motels and inns typically provide such things as restaurants, meeting rooms and/or other auxiliary facilities and services. A hotel, motel or inn is not a bed and breakfast lodging as defined and regulated elsewhere in this title. (Ord. 3745 § 1 (Att. A), 2011; Ord. 3699 § 1 (Att. B), 2009; Ord. 3508 § 7, 2003)

#### 17.08.100 "I" definitions.

<u>"Impervious surface" means surface area that does not allow for water infiltration, or has a runoff</u> <u>coefficient of 0.90 or more (e.g., nonpermeable pavement, solid rock, roofs, foundations, underground</u> <u>tanks and vaults, and similar areas).</u> Reserved. (Ord. 3745 § 1 (Att. A), 2011; Ord. 3699 § 1 (Att. B), 2009; Ord. 3508 § 7, 2003)

"Improvements" means structures, works or components thereof, including but not limited to streets, curbs, sidewalks, water and sanitary sewer systems, levee and drainage systems, street light systems, landscaping and electric, gas, telephone and television lines and cables and appurtenant equipment.

#### 17.08.110 "J" definitions.

"Junk or salvage yard" means any area where junk or salvage is bought, sold, exchanged, baled or packed, disassembled, kept, stored or handled. This definition shall also include auto or other vehicle or machinery wrecking or dismantling activities. This definition shall not include the processing of used, discarded or salvaged materials as part of a manufacturing operation located on the same property, and contractors' storage yards. (Ord. 3745 § 1 (Att. A), 2011; Ord. 3699 § 1 (Att. B), 2009; Ord. 3508 § 7, 2003)

#### 17.08.120 "K" definitions.

"Kennel" means a building, enclosure or portion of any premises in or at which dogs, cats or other domesticated animals are boarded or kept for hire, or in or at which dogs, cats or other domesticated animals are kept or maintained by any person than the owner thereof, or in or at which six or more cats or four or more dogs over the age of four months are kept or maintained. This definition shall include boarding kennels, but not pet shops, animal hospitals or zoos.

"Kiosk" means a small structure with one or more open sides that is used to vend merchandise (as newspapers) or services (as film developing).

"Kitchen" means any room or part of a room that is designed, built, used or intended to be used for cooking or preparation of food, including the term "kitchenette," but not including a bar or butler's pantry. (Ord. 3745 § 1 (Att. A), 2011; Ord. 3699 § 1 (Att. B), 2009; Ord. 3508 § 7, 2003)

#### 17.08.130 "L" definitions.

"Landscaping" means the placement, preservation, and the replacement of trees, shrubs, plants and other vegetative materials in accordance with an approved landscaping plan meeting the requirements set forth in this title for open space and planting requirements.

"Level of service (LOS)" means a quantitative standard for transportation facilities describing operational conditions. Level of service may be described for intersections (signalized or unsignalized) or street segments (between signalized intersections).

<u>"Livestock</u>" <u>f</u>-For the purposes of this title, "livestock" means horses, cows, llamas, sheep, goats, chickens, and pigeons.

"Lot area" means the total horizontal area within the lot lines, excluding any area seaward of the line of the ordinary high water mark, and excluding private streets and lot area in panhandles or flag lots narrower than thirty feet.

"Lot, corner" means a lot bounded on adjoining sides by streets.

"Lot coverage" means that portion of the total lot area covered by buildings, structures, and other impervious surfaces such as sidewalks and driveways.

"Lot depth" means the perpendicular distance measured from the midpoint of the front lot line to the rear lot line or, if necessary, to the extension of the rear lot line.

"Lot frontage" means the lot or parcel side where it adjoins a street, boulevard or access way.

"Lot, interior" means any lot other than a corner lot.

"Lot lines" means the property lines bounding the lot.

<u>A. Front. In the case of an interior lot, the front lot line or "street frontage" is the line separating the lot</u> from the street right-of-way. In the case of a corner lot, the shorter street frontage shall be the front lot line.

B. "Rear" means the lot line opposite and most distant from the front lot line; when the lot extends to tidal water, the rear lot line is the ordinary high water mark.

C. "Side" means any lot boundary that is not a front or rear lot line.

"Lot, through" means a lot having frontage on two streets that do not intersect at a lot line.

"Lot line, front" means a lot line, or segment of a lot line, that abuts a street. On a corner lot, the front lot line is the shortest of the lot lines that abut a street. If two or more street lot lines are of equal length, then the applicant or property owner can choose which lot line is to be the front lot line. However, a through lot has two front lot lines regardless of whether the street lot lines are of equal or unequal length.

"Lot line, rear" means a lot line that is opposite a front lot line. A triangular lot has two side lot lines but no rear lot line. For other irregularly shaped lots, the rear lot line is all lot lines that are most nearly opposite the front lot line.

"Lot line, side" means a lot line that is neither a front or rear lot line.

"Lot line, side street" means a lot line that is neither a front or rear lot line and abuts a street.

"Lot width" means the horizontal distance measured at the building setback line between the two opposite side lot lines. Average lot width shall be the average of the front and rear lot lines. (Ord. 3745 § 1 (Att. A), 2011; Ord. 3699 § 1 (Att. B), 2009; Ord. 3508 § 7, 2003)

#### 17.08.140 "M" definitions.

"Manufactured home" means a structure, built to conform to national standards embodied in the National Manufactured Housing Construction and Safety Standards Act of 1974, 42 USC 5401, et seq., administered by the United States Department of Housing and Urban Development, transportable in one or more sections, which, in the traveling mode, is twelve body feet or more in width or thirty-six body feet or more in length, or when erected on the site is eight hundred and sixtyfour or more square feet, and which is built on a permanent chassis and designed to be used as a dwelling with or without a permanent foundation as defined within the International Residential Code (IRC), connected to the required utilities, and includes mandatory plumbing, heating, air conditioning and electrical systems contained therein. A manufactured home displays a certificate from the United States Department of Housing and Urban Development.

<u>"Manufactured home, new" means a manufactured home that has not been previously occupied.</u> <u>The most commonly accepted definition of a "new manufactured home" also recognizes</u> <u>manufactured homes used as model homes as new.</u>

"Manufactured home site" means a parcel of land within a manufactured home subdivision park or lot of record, for the accommodation of one manufactured home, its accessory buildings or structures and accessory equipment for the exclusive use of the occupants. In the case of a manufactured home park, the boundaries of a manufactured home site are established on the approved plot plan. In the case of a manufactured home subdivision, the boundaries of the manufactured home site are the platted lot lines as established by the recorded subdivision. In the case of a lot of record, means a lot shown on an officially recorded plat or short plat or parcel of land officially recorded or registered as a unit of property and is described by metes and bounds, and lawfully established on the date of recording of the instrument first referencing the lot. "Manufactured home" means a single-family dwelling required to be built in accordance with regulations adopted by federal law (42 U.S.C. 5401 through 5403) and meet or exceed the requirements for a "designated manufactured home" as defined in RCW 35.63.106, now or hereafter amended.

"Medical clinic" means a building or portion of a building containing offices or facilities for providing medical, dental, or psychiatric services for outpatients only.

"Meeting hall" means a building, public or private, used for large gatherings of people.

"Microbrewery" or "microwinery" means the same as "brewery/winery" except for the following: a microbrewery shall have a capacity of not more than 15,000 barrels a year and a microwinery no more than 3,000 cases of wine per year. Per RCW 66.24.244(3), a microbrewery may also sell beer produced by another microbrewery or a domestic brewery for on- and off-premises consumption from its premises as long as the other breweries' brands do not exceed 25 percent of the microbrewery's on-tap offering of its own brands.

<u>"Mobile home" means a factory-built dwelling built prior to June 15, 1976, to standards other than the</u> <u>United States Department of Housing and Urban Development Code, and acceptable under applicable</u> <u>state codes in effect at the time of construction or introduction of the home into the state. Mobile</u> <u>homes have not been built since the introduction of the United States Department of Housing and</u> <u>Urban Development Manufactured Home Construction and Safety Act.</u>

"Modular home" means a factory-assembled structure, meeting Washington State Uniform Building Code Standards, and Title 14 of this code, designed primarily for use as a dwelling when connected to the required utilities that include plumbing, heating and electrical systems contained therein, does not contain its own running gear, and must be mounted on a permanent foundation. A modular home does not include a mobile home or manufactured home.

"Mobile home" means a structure, transportable in one or more sections, which, in the traveling mode, is eight body feet or more in width or forty body feet or more in length or, when erected on site, is three hundred twenty or more square feet and which is built on a permanent chassis and designed to be used as a dwelling with or without a permanent foundation when connected to required utilities and includes the plumbing, heating, air conditioning and electrical systems contained therein and manufactured prior to June 15, 1976.

"Mobile home, recreational park model" means a trailer-type unit that is primarily designed to provide temporary living quarters for recreational, camping or seasonal use and that meets the following criteria:

A. Built on a single chassis, mounted on wheels;

B. Having a gross trailer area not exceeding four hundred square feet (37.15 square meters) in the set-up mode; and

#### C. Certified by the manufacturer as complying with ANSI A119.5.

Mortuary". See "funeral home," "funeral chapel" or "mortuary."

"Motel" means a building or group of buildings that contain individual sleeping quarters or dwelling units which are occupied, or intended to be occupied, for compensation. Motels typically do not provide such things as restaurants, meeting rooms, and/or other auxiliary facilities and services. This definition includes auto cabins, auto courts, tourist courts, and motor hotels, but does not include hotels.

"Museum" means a building devoted to the care, study and display of objects of lasting historic interest. (Ord. 3745 § 1 (Att. A), 2011; Ord. 3699 § 1 (Att. B), 2009; Ord. 3508 § 7, 2003)

#### 17.08.150 "N" definitions.

"Native species" means tree, shrub, or ground cover plant species that occur or live naturally in the Columbia River region.

"Nonconforming building or structure" means a legally established building or structure that was constructed prior to adoption of the ordinance codified in this title, or applicable amendments thereto, and that does not conform to present setback, lot coverage or other development requirements of this title.

"Nonconforming lot" means a lot that was lawfully created but does not conform to the lot requirements of the zone in which it is located.

"Nonconforming use" means any preexisting structure or a legally established use of land that has been continued, but does not conform to the regulations of the zone in which it is located as determined by this title, or amendments thereto.

"Nuisance" means any use, activity or structure that interferes with the enjoyment and use of one's property by endangering personal health or safety, offending human senses and/or failing to conform with the provisions, intent or standards of the district in which the use, activity or structure occurs. (Ord. 3745 § 1 (Att. A), 2011; Ord. 3699 § 1 (Att. B), 2009; Ord. 3508 § 7, 2003)

#### 17.08.160 "O" definitions.

<u>"Office" means a room or group of rooms used for conducting the affairs of a business, profession,</u> <u>service, industry, or government and generally furnished with desks, tables, files, and communication</u> <u>equipment.</u>

"Off-street parking" means all off-street areas designed, used, required or intended to be used for the parking of motor vehicles. See Chapter 19.78 LMC for parking standards.

"On-street parking" means parking in the street right-of-way, typically in parking lanes or bays. Parking may be parallel or angled in relation to the edge of the right-of-way or curb.

"Open space" means land and/or water area that is predominantly undeveloped, and is set aside to serve the purposes of providing park and recreation opportunities, conserving critical areas and character. Open space excludes tidelands, shorelands, yards required by this title, areas occupied by dwellings, impervious surfaces not incidental to open space purposes, individual lots or land regulated under provisions of Chapter <u>16.20</u>, and areas that were clear cut or extensively logged within five years of submittal.

"Ordinary high water mark" means the mark on all lakes, streams and tidal water that will be found by examining the bed and banks and ascertaining where the presence and action of waters are so common and usual, and so long continued in all ordinary years, as to mark upon the soil a character distinct from that of the abutting upland, in respect to vegetation. If the ordinary high water line cannot be found, the ordinary high water mark adjoining fresh water shall be the line of mean high water.

"Outdoor storage" means the outdoor storage of goods for more than seventy-two hours. Outdoor storage includes, but is not limited to, sales or storage yards for automobiles, trailers, moving equipment boats, construction equipment and materials, items used for manufacture, and auto wrecking yards. Temporary outdoor sales displays less than one hundred square feet in ground area per business establishment parking lots, moorage areas in marinas, and outdoor sales and storage areas of commercial nurseries are not defined as outdoor storage.

"Overlay district" means a geographic area that constitutes a mapped district superimposed over the underlying zone on the official zoning map. (Ord. 3745 § 1 (Att. A), 2011; Ord. 3699 § 1 (Att. B), 2009; Ord. 3508 § 7, 2003)

"Owner" means the owner of the title to real property or the contract purchaser of real property of record, as shown on the latest assessment records in the office of the county assessor. "Owner" also includes a deed holder or contract purchaser whose name does not appear in the latest assessment records, but who presents to the city a copy of a deed or contract of sale showing date, book, and page of recording.

#### 17.08.170 "P" definitions.

"Park and ride lot" means an area intended to accommodate parked vehicles during normal commuting hours where commuters park their vehicles and continue travel to another destination.

"Park and ride lot, shared-use" means a parking lot that was originally developed for a limited, nonresidential use, such as a church or theater, and serves the same function as a park and ride lot. A shared-use park and ride lot requires no expansion of existing parking area or number of spaces or any other development beyond maintenance, signage and striping normally conducted for this purpose.

"Parking lot" means an area intended to accommodate parked vehicles and is not accessory to a singlefamily residence. "Parking space" means a space within a parking lot, exclusive of access drives, used to park a vehicle and having access to a public street.

"Passive recreational facilities or uses" means recreational facilities or uses that do not involve or allow motorized vehicles such as trails and wildlife and nature preserves.

"Pawnshop" means establishments who lend money on goods deposited until redeemed.

"Pedestrian orientation" means that the location and access to structures, site configuration and elements, types of uses permitted at street level, building front design, and location of signs are based on the needs of persons on foot.

"Permitted uses" means those uses set forth and defined in the text and tables of this title and are permitted on any site in a zoning district provided district standards are met. In some cases a permitted use may require review by the administrative official.

"Performance bond" means a form of security executed by a surety company authorized to transact business in the state of Washington, securing to the city the satisfactory completion of required improvements and fulfilling the requirements of this chapter.

"Personal services" means uses that offer specialized goods and services including barbershops, beauty shops, dry cleaning, tanning salons, tattoo parlors, clothing repair or tailoring and other similar establishments.

"Pet shop" means establishments engaged in the retail sale of pets, pet food, supplies and the grooming of pets and other small animals.

"Produce stand" means a temporary building, structure, or land area used for the sale of fresh whole fruits, vegetables, grains, seeds, and/or nuts. A produce stand may include, as incidental and accessory to the principal use, some limited nonfood items, and these products shall consist of no more than 15 percent of the gross sales area. A temporary building or structure shall not be permanently affixed to the ground and shall be readily removable in its entirety.

"Personal and Pprofessional services" means uses such as accounting firms, credit bureaus, collection agencies, advertising agencies, contractor's offices, ambulance service companies, employment agencies, finance companies, insurance agents, income tax return preparers, investment counseling firms, lawyer's offices, or real estate companies.

"Political signs" means signs about nonpartisan elections, bond measures, initiatives, and similar matters and the customary, partisan politics. Political signs do not include permanent outdoor advertising structures or billboards, which are regulated by the other sections of this chapter, despite whether political advertising is carried on such outdoor advertising structures or billboards. "Protection zone" means the zone at grade level located directly below the canopy and within the drip line. (Ord. 3745 § 1 (Att. A), 2011; Ord. 3699 § 1 (Att. B), 2009; Ord. 3508 § 7, 2003)

#### 17.08.180 "Q" definitions.

Reserved. (Ord. 3745 § 1 (Att. A), 2011; Ord. 3699 § 1 (Att. B), 2009; Ord. 3508 § 7, 2003)

#### 17.08.190 "R" definitions.

"Recreation facilities, active" refers to a mix of uses in a neighborhood park that may include facilities or facility types such as athletic fields, buildings or structures for recreational activities, concessions, community garden, courses or courts, children's play area, dog play area, or a bike path.

"Recreational facilities, passive" refers to a mix of uses in a neighborhood park, undeveloped land or minimally improved lands such as landscaped areas, natural area or sensitive areas, ornamental gardens, nonlandscaped green space, stairways, decorative fountains, picnic areas, water bodies, or trails without recreational staffing.

"Recreational vehicle" means a vehicle, such as a motor home, travel trailer, <u>recreational park model</u>, truck/camper combination or camper trailer, that is designed for human habitation for recreational or emergency purposes and that may be moved on public highways without any special permit for long, wide or heavy loads.

<u>"Mobile home, recreational park model" means a trailer type unit that is primarily designed to provide</u> temporary living quarters for recreational, camping or seasonal use and that meets the following criteria:

A. Built on a single chassis, mounted on wheels;

B. Having a gross trailer area not exceeding four hundred square feet (37.15 square meters) in the set-up mode; and

C. Certified by the manufacturer as complying with ANSI A119.5.

"Recycling center" means a collection point for small refuse items, including, but not limited to, bottles and newspapers, located either in a container or a small structure.

"Religious facility" means a facility in which the primary focus is religious worship. A religious facility may also include related activities including religious education, counseling, assembly rooms, kitchen, and a rectory or parsonage.

"Replat" means the division of a lot(s) or parcel(s) of land that is already a part of an existing subdivision. The term "replat" shall be regarded as synonymous with the terms "resubdivison" and "resegregation."

<u>"Residential treatment facility" means a residential building that is licensed by the state to provide</u> <u>residential and domiciliary care to five or more individuals, or to provide rehabilitative treatment or</u> <u>services to individuals. Residential treatment facilities generally provide a limited-term living</u> arrangement for their residents in a family-like setting. Such facilities also provide rehabilitative services other than basic living skills training, often intended to provide residents with the future ability to live independently. Such facilities may provide medical treatment as an integral part of a rehabilitative program.

"Retail sales and services" means sales and service uses that offer items and/or services to the general public at retail prices. Such retail sales and services are available, through a storefront, to walk-in customers. Examples of retail sales and services include but are not limited to antique shops, barber shops, beauty shops, bicycle shops, bookstores, butcher shops, china and glassware stores, cigar stores, clothing stores, confectionery stores, department stores, drapery stores, dress suit rental, drugstores, dry goods stores, floor covering stores, florists, furniture stores, gift and souvenir shops, spores, musical instrument stores and repair shops, newsstands, paint stores, photographic supply and camera shops, shoe repair shops, sporting goods stores, stationery stores, taxidermists, variety shops, and watch, clock and jewelry repair. "Retail" means the selling of goods, wares, or merchandise directly to the ultimate consumer or persons without a resale license.

"Right-of-way, public" means the property held by the city or other governmental jurisdiction for existing and/or future public access including land occupied or intended to be occupied by a street, crosswalk, pedestrian and bike paths, railroad, road, electric transmission line, oil or gas pipeline, water main, sanitary or storm sewer main, street trees or other special use. The usage of the term "right-of-way" for land division purposes shall mean that every right-of-way hereafter established and shown on a plat or map is to be separate and distinct from the lots or parcels adjoining such right-of-way and not included within the dimensions or areas of such lots or parcels.

"Roadside produce stand" means an establishment engaged in the retail sale of local fresh fruits and vegetables and having permanent or semi-permanent structures associated with such use. <u>No roadside</u> <u>stand, building or structure shall be more than 750 square feet in ground floor area.</u> (Ord. 3745 § 1 (Att. A), 2011; Ord. 3699 § 1 (Att. B), 2009; Ord. 3508 § 7, 2003)

#### 17.08.200 "S" definitions.

"Sanitarium" or "sanatorium" means a health station or retreat or other place where resident patients are kept, and which specializes in giving clinical, temporary and emergency services of a medical or surgical nature to patients and injured persons and is licensed by state agencies under provision of law to provide facilities and services in surgery, obstetrics and general medical practice, as distinguished from treatment of mental and nervous disorders.

"Screen" means a system of vegetation located within the perimeter landscape to provide varying degrees of visual separation between land uses and site development.

"Second-hand/consignment store" means an establishment engaged in the retail sale of used clothing, sports equipment, appliances and other merchandise.

"Self-service storage facility" means an establishment containing separate storage spaces that are leased or rented as individual units for the storage of household or business goods.

"Setback" means the minimum allowable horizontal distance from a given point or line of reference, such as a street right-of-way, to the nearest vertical wall or other element of a building or structure as defined in this chapter.

"Sexually oriented business" means those businesses defined as follows; an establishment, including the following defined uses or any similar establishment to which customers are invited or permitted access and which, for consideration of any kind, offers adult materials to such customers:

A. "Adult arcade" means an establishment where, for any form of consideration, one or more still or motion picture projectors, slide projectors, or similar machines, or other image-producing machines, for viewing by five or fewer persons each, are used to show films, motion pictures, video cassettes, slides, or other photographic reproductions which are characterized by the depiction or description of specified sexual activities or specified anatomical areas.

B. "Adult bookstore," "adult novelty store" or "adult video store" means a commercial establishment which has a significant or substantial portion of its interior business or advertising to the sale or rental, for any form of consideration, of any one or more of the following:

1. Books, magazines, periodicals, or other printed matter, or photographs, films, motion pictures, video cassettes, slides, or other visual representations, which are characterized by the depiction or description of specified sexual activities or specified anatomical areas; or

2. An establishment may have another significant or substantial portion of its stock-in-trade that does not involve the offering for sale or rental of materials depicting or describing specified sexual activities or specified anatomical areas and still be categorized as an adult bookstore, adult novelty store, or adult video store. Such other business purposes will not serve to exempt such establishments from being categorized as an adult bookstore, adult novelty store, or adult video store so long as one of its principal business purposes is offering for sale or rental, for some form of consideration, the specified materials which depict or describe specified anatomical areas or specified sexual activities. Therefore, any establishment having twenty percent or more of its stock-in-trade or revenues that come from trading in material depicting or describing specified sexual activities or specified anatomical areas shall be categorized as an adult bookstore, an adult novelty store, or an adult video store.

C. "Adult cabaret" means a nightclub, bar, restaurant, or similar commercial establishment, whether or not alcoholic beverages are served, which features:

1. Persons who appear nude or semi-nude;

2. Live performances that are characterized by the exposure of specified anatomical areas or by specified sexual activities;

3. Films, motion pictures, video cassettes, slides, or other photographic reproductions that are characterized by the depiction or description of specified sexual activities or specified anatomical areas.

D. "Adult motel" means a hotel, motel, or similar commercial establishment which:

1. Offers accommodation to the public for any form of consideration and provides patrons with closed-circuit television transmissions, films, motion pictures, video cassettes, slides, or other photographic reproductions which are characterized by the depiction or description of specified sexual activities or specified anatomical areas, and which has a sign visible from the public right-of-way which advertises the availability of this adult type of photographic reproductions; or

2. Offers a sleeping room for rent for a period of time that is less than twenty hours; or

3. Allows a tenant or occupant of a sleeping room to subrent the room for a period of time that is less than twenty hours.

E. "Adult motion picture theater" means a commercial establishment where films, motion pictures, video cassettes, slides, or similar photographic reproductions characterized by the depiction or description of specified anatomical areas or specified sexual activities are regularly shown for any form of consideration.

F. "Adult theater" means a concert hall, theater, auditorium, or similar commercial establishment that, for any form of consideration, regularly features persons who appear nude or semi-nude, or live performances which are characterized by exposure of specified anatomical areas or specified sexual activities.

G. "Nude or semi-nude model studio" means any place where a person who appears nude or semi-nude or displays specified anatomical areas is provided for money or any form of consideration to be observed, sketched, drawn, painted, sculptured, photographed, or similarly depicted by other persons.

H. "Specified anatomical areas" means and includes any of the following:

1. Less than completely and opaquely covered human genitals, pubic region, buttocks, anus or female breasts below a point immediately above the top of the areola; or

2. Human male genitals in a discernibly turgid state, even if completely and opaquely covered.

I. "Specified sexual activities" means and includes any of the following:

1. The fondling or other intentional touching of human genitals, pubic region, buttocks, anus, or female breasts; or

2. Sex acts, normal or perverted, actual or simulated, including intercourse, oral copulation, or sodomy; or

3. Masturbation, actual or simulated; or

4. Human genitals in a state of sexual stimulation, arousal or tumescence; or

5. Excretory functions as part of or in connection with any of the activities set forth in subsections I1 through 4 of this definition.

"Sign" means any communication device, structure, placard or fixture that is visible from any public rightof-way or pedestrian path or sidewalk and is intended to aid in promoting the sale of products, goods, services or events or to identify a building using graphics, letters, figures, symbols, trademarks or written copy. Painted wall designs or patterns that do not represent a product, service or trademark or that do not identify the user are not considered signs; only that part of the design or pattern that cannot be distinguished from the sign shall be considered part of the sign. The different types of signs addressed in this chapter are defined as follows:

A. "<u>Sign - Billboard</u>" means an off-premises freestanding sign.

**B.** <u>"Sign -</u> "Business complex" means a freestanding sign that is intended to provide for the advertising and identification of multiple businesses located on a single parcel.

<u>"Sign - C. "</u>Directional sign" means a sign that contains specific directional information and whose primary purpose is directional.

<u>"Sign - D.</u>"Electric-sign" means any sign that is illuminated by an artificial light source either internally or outside of the sign.

<u>"Sign - E.</u> "Fascia sign" means a sign attached or erected parallel to and not extending more than eighteen inches from the facade or face of any building to which it is attached and supported throughout its entire length with the exposed face of the sign parallel to the plane of the wall or facade. Signs on awnings or exterior windows and murals that include copy will be regulated as wall signs.

<u>"Sign - F. "</u>Flashing-sign" means any sign that, by movement or by other method or manner of illumination, flashes on or off, winks, blinks with varying light intensity, shows motion, or creates the illusion of motion or revolves in a manner to create the illusion of being on or off or that rotates or turns. This definition does include electronic reader board signs and barber poles.

<u>"Sign - G.</u> "For sale/lease/rent-sign" means a sign advertising the availability of real property for lease, rent or sale.

<u>"Sign - H.</u>"Freestanding-sign" means a sign supported by structures or supports that are placed on, or anchored in, the ground and that are independent from any building or structure.

<u>"Sign - I.</u> "Freeway-sign" means a sign situated within a radius of one thousand feet from a freeway entry/exit point, but not separated by a physical barrier from the entry/exit intersection. A freeway sign is primarily oriented to the passing motorist on the adjacent freeway, and shall identify businesses such as regional shopping malls, eating, lodging or service station facilities that serve the traveling public. No wallmounted sign can be classified as a freeway sign.

<u>"Sign - J.</u>"Message board sign" means a sign with manual or electronic changing type that can display letters and numbers to depict a message. Message board signs must include the time and temperature in their display.

"Sign - Monument" is a sign not attached to a building, not more than five feet in height or twenty feet in length, which is attached to the ground by means of a wide base of solid appearance. Monument signs must be designed so as to be compatible with adjacent architecture and landscaping, and must be constructed with materials conductive to abutting structures and the surrounding area. They may not be constructed from fabric or banner material.

<u>"Sign - K. "</u>Off-premises sign" means any sign that advertises an establishment, merchandise, services, goods or entertainment that is sold, produced, manufactured or furnished at a location other than on the property on which the sign is located and that does not relate strictly to the lawful use of the premises on which it is located. Lawful use is defined as a sign which indicates the business transacted, services rendered, goods sold or produced on the premises, name of the business and/or name of the person, firm or corporation occupying the premises.

<u>"Sign - L.</u> "Political sign" means a sign related to nonpartisan elections, bond measures, initiatives, and similar matters and to the customary partisan politics. Political signs do not include permanent outdoor advertising structures or billboards.

<u>"Sign - M. "</u>Projecting sign" means a sign that is affixed to a building or wall and projects horizontally from the surface of such a building or wall face further than eighteen inches.

<u>"Sign - N.</u> "Rooftop sign" means any sign that is located on a roof of a building or structure.

<u>"Sign - O.</u>"Rotating sign means any sign that spins, rotates, moves up and down or otherwise moves in any other fashion to give an illusion of movement, not including barber poles.

<u>"Sign - P.</u>"Sandwich board sign" means a portable sign, typically in the shape of an inverted V, with two sign boards attached to each other at the top of the sign; also known as a sandwich board or A-frame

sign. Each board shall be considered a separate sign face for purposes of determining allowable area of sign.

<u>"Sign - Q.</u> "Special service sign" means a guide sign located within the public right-of-way that provides road users with business identification and directional information for services and for eligible attractions.

<u>"Sign - R.</u> "Temporary-sign" means any sign or advertising display constructed of cloth, wood, canvas, light fabric, paper or other light materials with or without frames intended to be displayed for a limited time only as determined by the planning director, and not permanently mounted.

"Sign - Wall" is any permanent sign that is attached parallel to and extending not more than ten inches from the wall of a building. This includes painted, individual letter, cabinet signs and signs attached to a mansard roof (if constructed at an angle of seventy-five degrees or more from horizontal). No more than two wall signs are permitted per building face, and in combination with all other permitted signs shall not exceed ten percent of wall area.

"Significant tree" means any living woody perennial plant characterized by a main stem or trunk having many branches, including the following:.

1. Evergreen tree ten inches in diameter or greater, measured four feet above existing grade; or

2. Deciduous tree twelve inches in diameter or greater, measured four feet above existing grade; or

3. All trees located within a required critical area buffer as defined in Title <u>18</u>.

"Stormwater management" means the collecting, conveyance, channeling, holding, retaining, detaining, infiltrating, diverting, treating, or filtering of surface water, ground water, and/or runoff, together with applicable managerial measures.

"Street" means a public way that provides vehicular circulation or primary access to abutting properties, inclusive of arterials, collector streets and local streets and exclusive of alleys. Physically, a street is the improved and maintained portion of a right-of-way that is designated for vehicular use.

"Street-facing facade/wall" means all the wall planes of a structure as seen from one side or view that are at an angle of 45 degrees or less from a street lot line.

"Structure" means any manmade assemblage of materials extending above or below the surface of the earth and affixed or attached thereto.

"Structure height" means the highest point above grade of a structure other than a building, except as otherwise provided by this code. (Ord. 3745 § 1 (Att. A), 2011; Ord. 3699 § 1 (Att. B), 2009; Ord. 3508 § 7, 2003)

## 17.08.210 "T" definitions.

"Tent" means any structure, enclosure or shelter constructed of canvas, plastic or other pliable material supported in any manner except by air or the contents it protects.

"Temporary use" means a use of property intended for a limited period of time and does not involve the construction or alteration of any permanent structure.

"Townhouse" means a form of attached housing comprised of a single building where dwelling units are separated by vertical fire walls. Each unit is located on its own individual legal lot of record, has its own independent access and its own front and rear yard.

"Transitional housing facility" means a project that has as its purpose facilitating the movement of homeless individuals and families to permanent housing within a reasonable amount of time (usually 24 months). Transitional housing includes housing primarily designed to serve deinstitutionalized homeless individuals and other homeless individuals with mental or physical disabilities and homeless families with children.

"Tree canopy" means the total area of the tree or trees where the leaves and outermost branches extend, also known as the "drip line."

"Tree stand" means at least five or more existing trees forming a continuous canopy, each having a sixinch diameter or greater, measured four feet above existing grade. Trees may be evergreen or deciduous varieties. (Ord. 3745 § 1 (Att. A), 2011; Ord. 3699 § 1 (Att. B), 2009; Ord. 3508 § 7, 2003)

"Triplex" means a building containing three dwelling units, designed for occupancy by not more than three families living independently from each other.

## 17.08.220 "U" definitions.

"Use" means the purpose which land, buildings, or structures now serve or for which such are occupied, arranged, designed, or intended.

"Use, change of" means the change of a use within the classified use of any structure, portion thereof or premises which is permitted in a particular zoning district. A change within the same category of permitted uses (for example, a change from one restaurant to another, or a change from one retail store to another) shall not be considered to be a change of use. A change in use from a vacant structure to an occupied structure shall be considered a change of use, unless the use is a resumption of a prior use. For the purposes of this section, the prior use includes the last occupied use of the vacant structure; provided, that such vacancy has occurred for a duration of less than twelve consecutive months.

"Use, primary" means the purpose for which land or a building is designed, arranged or intended, or for which it is occupied, maintained, let or leased.

"Use, secondary" means a minor or secondary function for which a lot, building or structure is used in conjunction with, but subordinate and incidental to, its primary use.

"Utility services" means electric substations, gas metering stations, sewer lift stations, telephone and communications relay or switching stations, municipal/public water works (including pumping stations and reservoirs), power booster or conversion plants, and similar utility facilities, all with their necessary buildings, apparatus or appurtenances thereto. For purposes of this title, "utility services" does not include local transmission and collection lines, pipes, conductors, or utilities located underground. Utility services are not subject to the minimum lot size requirements of the zoning district in which they are located (except as required for domestic water, sewage disposal and soil percolation rates); provided, that they meet all other requirements of the zoning district in which they are located. (Ord. 3745 § 1 (Att. A), 2011; Ord. 3699 § 1 (Att. B), 2009; Ord. 3508 § 7, 2003)

#### 17.08.230 "V" definitions.

"Variance" means a relaxation of the terms of the zoning ordinance where such variance will not be contrary to the public interest and where, owing to conditions peculiar to the property that are not the result of the actions of the applicant, a literal enforcement of the ordinance would result in unnecessary and undue hardship.

"Veterinarian clinic" means a building or portion of a building used for animal health care. A veterinarian clinic may include the incidental boarding of animals undergoing treatment.

"View" means the ability to observe an expanse of open space, including the Cowlitz or Columbia River corridor or the cityscape, from the ground floor level of an existing residence. (Ord. 3745 § 1 (Att. A), 2011; Ord. 3699 § 1 (Att. B), 2009; Ord. 3508 § 7, 2003)

#### 17.08.240 "W" definitions.

"Wholesale trade" means establishments or places of business primarily engaged in selling merchandise to other businesses, including retailers, industrial, commercial, institutional, or professional business users, other wholesalers, or acting as agents or brokers and buying merchandise for, or selling merchandise to, such individuals or companies.

"Wireless communication facility" means an unstaffed facility for the transmission and reception of lowpower radio signals consisting of an equipment shelter or cabinet, a support structure, antennas (e.g., omni-directional, panel/directional or parabolic) and related equipment.

"Wireless communication facility category 1" is a wireless communication facility that consists of antennas equal to or less than four feet in height with an area of not more than five hundred eighty square inches in the aggregate (e.g., fourteen-inch-diameter parabola or 2.6-foot by 1.5-foot panel) that is affixed to an existing structure that is not considered a component of the facility.

"Wireless communication facility category 2" is an attached wireless communication facility that consists of antennas equal to or less than ten feet in height or up to one meter (39.37 inches) in diameter and with

an area not more than thirty square feet in the aggregate that is affixed to an existing structure that is not considered a component of the facility.

"Wireless communication facility category 3" is an attached wireless communication facility that consists of antennas equal to or less than fifteen feet in height or up to one meter (39.37 inches) in diameter and with an area not more than one hundred square feet in the aggregate that is affixed to an existing structure that is not considered a component of the facility.

"Wireless communication facility lattice tower" is a wireless communication support structure that consists of metal crossed strips or bars to support antennas and related equipment.

"Wireless communication facility monopole" is a wireless communication facility that consists of a support structure, the height of which shall not exceed one hundred twenty feet in height not including antennas. (Ord. 3745 § 1 (Att. A), 2011; Ord. 3699 § 1 (Att. B), 2009; Ord. 3508 § 7, 2003)

#### 17.08.250 "X" definitions.

Reserved. (Ord. 3745 § 1 (Att. A), 2011; Ord. 3699 § 1 (Att. B), 2009; Ord. 3508 § 7, 2003)

## 17.08.260 "Y" definitions.

"Yard" means an open space on a lot or parcel that is required by this title to be unoccupied and unobstructed from the ground upward, except as otherwise provided in this title.

"Yard, front" means an open space extending from a building to the front lot line.

"Yard, rear" means an open space extending from a building to the rear lot line.

"Yard, side" means an open space extending from a building to the side lot line. When a parcel has two or more front yards, the remaining yards are to be considered side yards.

"Youth-oriented business or activity" means a business utilizing a permanent building or facility where children under the age of eighteen years are invited onto the business premises in conjunction with such business activity and at least fifty percent of the business revenue is generated from their patronage. (Ord. 3745 § 1 (Att. A), 2011; Ord. 3699 § 1 (Att. B), 2009; Ord. 3508 § 7, 2003)

#### 17.08.270 "Z" definitions.

"Zero lot line" means a form of residential development in which individual dwelling units are placed on separately platted lots with a zero setback to one property line. They may be attached to each other but not necessarily.

"Zone" means one of the classifications of permitted uses into which the land area of the city is divided.

"Zoning map" means the official map that identifies and delineates boundaries of the city's zoning classifications. (Ord. 3745 § 1 (Att. A), 2011; Ord. 3699 § 1 (Att. B), 2009; Ord. 3508 § 7, 2003)

# Chapter 17.15 PERMITTED, ADMINISTRATIVE AND CONDITIONAL USES

#### Sections:

- 17.15.010 Designations.
- 17.15.015 Similar Uses
- 17.15.020 Land Use Table
- 17.15.030 Footnotes.
- 17.15.040 Use Performance Standards

## 17.15.010 Designations.

- A. Type I uses listed in Table 17.15 <u>shall be reviewed in accordance with the review process described</u> with Section 17.10.035, Title 18B, and are permitted subject to review by the administrative official for compliance with Section 17.10.035 and the applicable standards of this title.
- B. The Type II and Type III uses listed in Table 17.15, and all matters directly related thereto <u>shall be</u> reviewed in accordance with the review process described in Section 17.10.040, Title 18B, and the applicable standards of this title possess characteristics that warrant review consistent with Title 18B, and Chapter 17.10.040, to ensure:
  - 1. Consistency with the city comprehensive plan goals, objectives, policies and development criteria;
  - 2. The intent, character and development standards appropriate to the zoning district within which it is to be located;
  - 3. Compatibility with other uses; and
  - 4. Other relevant requirements of state or county law.
- C. If no symbol appears in the box at the intersection of the column and row, the land use is not allowed in that district.
- D. Use classifications are listed on the vertical axis and City of Kelso zoning districts are shown on the horizontal access.
- E. If a number appears next to the review classification symbol at the intersection of the column and row than that use is subject to special standards listed as footnotes following Table 17.15 in Section 17.15.030.
- F. If a letter appears adjacent to the use classification than that land use is subject to performance standards listed in Section 17.15.040. These standards are in addition to other applicable standards of the Kelso Municipal Code.
- G. <u>C.</u> If a proposed use is to be situated on property within the jurisdictional boundaries of the Kelso Critical Areas Ordinance/Shoreline Master Program, it shall be subject to the permits and procedural requirements thereof in addition to all applicable standards of this title. If a conflict exists between the standards of the Kelso Critical Areas Ordinance/Shoreline Master Program and this title, the more restrictive provisions shall apply.

## 17.15.015 Similar Uses.

- A. When a proposed use is not classified within any of the categories of Table 17.15, but appears to be similar in character and consistent with the purpose of the zoning district, the matter may be referred to the administrative official to determine whether or not the unclassified use is similar to a use currently listed as a Type I, II or III use for the zoning district.
- B. Similar use requests may be initiated by written application and accompanying fee, or directly by the Administrative official. Each request shall set forth the specific basis for the request and its compliance with subsection D. below.
- C. The administrative official may consult with any interested, affected or concerned agencies or persons before making a similar use determination.
- D. The administrative official shall not approve a similar use determination request unless evidence is presented to demonstrate that the proposed use will comply with the purpose, intent, goals, objectives and policies of the Comprehensive Plan and the zoning district in which it is proposed to be located. The administrative official shall state the reasons upon which the determination is based.
- E. If the administrative official finds that the proposed use is similar, he shall also establish whether the proposed use shall be processed as a Type I, II or III use according to Chapter 17.10. If a proposed use is not determined to be similar, it shall not be considered an allowable use. Similar use determinations may be appealed to the Hearing Examiner as provided in Chapter 17.10 and Title 18B.

## 17.15.020 Land Use Table.

The following Table 17.15 indicates those uses which may be permitted through Type I, II or III review in the various zoning districts defined in this title. In addition to Table 17.15, reference to the individual zoning districts and, where indicated, the regulatory notes of Section 17.15.030 (footnotes) and definitions of Chapter 17.08, is necessary in order to determine if any specific requirements apply to the listed use.

- A. If no symbol appears in the box at the intersection of the column and row, the land use is not allowed in that district.
- B. Use classifications are listed on the vertical axis and City of Kelso zoning districts are shown on the horizontal access.
- C. If a number appears next to the review classification symbol at the intersection of the column and row than that use is subject to special standards listed as footnotes following Table 17.15 in Section 17.15.030.
- D. If a letter appears adjacent to the use classification that land use is subject to performance standards
   listed in Section 17.15.040. These standards are in addition to other applicable standards of the Kelso
   Municipal Code.

Table 17.15			-	-			-			
Table 17.15 Allowable Land Uses	Residential Single-Family	Res <u>idential</u> . Multi-family	Open Space	Commercial - Town Center	Commercial - West Kelso	Commercial Neighborhood Service Center	Commercial Specialty Retail & Services	Commercial - Major Retail	<u>Industiral</u> Light Manufacturing	<u>Industrial</u> General Manufacturing
	RSF	RMF	OPN	СТС	СWК	CNH	CSR	CMR	ILM	IGM
RESIDENTIAL										
Single-family Residence (A)(NL)	Ι	I 1		I 1	I 1	I 1	I 1	I 1		[
Duplex ( $\underline{NL}$ )	I 2	I 3		Ι	Ι					
Multiple-family dwellings, including rooming & boarding houses, triplexes, 4 plexes, condominiums, apartment houses and apartment courts Family Home Services* (C)Day Care Family home*	I	I		I 4	I 4	<b>I</b> 4	<b>I</b> 4	I 4		
Group Care Facility, Large* (D)Day Care Mini- center*	1	I								
Day Care-Adult*	Π	II								
Adult Family home	II	II		<u>I</u> 1	$\underline{I}_1$	<u>I</u> 1	$\underline{I}_1$	$\underline{I}_1$		
Expansion and/or reconstruction of a residence	Ι	Ι	III							
Mobile Home Parks & Subdivisions (B)		II								
Livestock* ( <u>R</u> T)	I16									
Accessory Apartment* ( $\Psi \underline{T}$ )	Π									
Temp Mfg Home for Aged Relative (₩ <u>U</u> )	II									
	RSF	RMF	OPN	СТС	CWK	CNH	CSR	CMR	ILM	IGM
AMUSEMENT AND RECREATION								-		
Recreation Facilities, Active*	П	Π	III <u>18</u>	I 5	Ι	Ι	Ι	Ι	II	II
Recreation Facilities, Passive*	Ι	Ι	Ι							ļ
Fitness Centers/Sports Clubs				<del>II-s</del>	Ŧ	<mark>I∕-II</mark> 7	Ŧ	Ŧ	Ħ	ļ
Participant sports and recreation-indoor				III 5	Ι	I / II7	Ι	Ι	II	ļ
Participant sports and recreation-outdoor			III <u>18</u>		II		II	Ι		ļ
Trails			Ι							ļ
Wildlife and Nature Preserves			Ι							ļ
	<u>RSF</u>	RMF	<u>OPN</u>	CTC	СWК	<u>CNH</u>	<u>CSR</u>	CMR	ILM	IGM
COMMUNITY SERVICES	<u> NOT</u>	<u> Anne</u>							112111	1011
Art Galleries, Non-commercial	II	II								
Auditoriums, clubhouses, meeting halls				<u>₩_II</u> 55	Ι		Ι	Ι		
Community Centers & Recreation Facilities	II	II		<u>II</u> 54-5	I	Ι	I	I	Ι	Ι
Educational, cultural, or governmental	II	II		<u>III</u>	I	III	I	I	II	I
					-					-
	Ш	III		III	Ι	I7	I	Ι		Į.
Health Care Facilities*		III		II II		I7 I	I I	I		
				<u>II</u> <u>II</u>	І <u>Ш</u>		I I			
Health Care Facilities* Clinics walk in*	III					Ī	I <u>I</u> I			

## **Table 17.15**

Assisted Living Home*	П	III				Π				
Post Office				Ι						
Religious Facilities	II <del>II</del>	IIH		<u>II</u> ₅ <del>II</del> ₅	III	III 17	II <del>I</del>	IIH	II <del>II</del>	III
Social and fraternal clubs and lodges	_	II6			II			_		
Group Home*	П	II								
State Licensed Child Day Care CenterHalfway										
House*	II	II		<u>II</u> 5 <mark>H</mark> 5	Ŧ	Ŧ	Ŧ	Ŧ	Ŧ	Ŧ
Family Day Care Homes*Day Care Center*	III	<u>II</u> I		<u>I</u> 5 <del>I</del> -5	<u>II</u> I	<u>II</u>	<u>II</u>	<u>II</u>	II	
Child Day Care Centers*Transitional Housing*	II	II		<u>II</u> 5-H5	-	Ŧ	Ŧ	Ŧ	Ŧ	Ŧ
	RSF	RMF	OPN	CTC	CWK	CNH	CSR	CMR	ILM	IGM
MANUFACTURING	1	1		1	1	1	1	1		1
Agriculture* including agricultural processing									II	Ι
Fabrication, manufacture, assembly, processing, packaging, repair, servicing of goods.									I9	<b>I</b> 9
Any principally permitted use whose operations are predominantly out-of-doors rather than completely enclosed within a building									П	Ι
Aquaculture			Π							
Commercial Indoor Storage									Ι	Ι
Commercial moving and freight terminals									II	Ι
Computer and electronic equipment and products									Ι	Ι
Food Products									Ι	Ι
Furniture and Fixtures									Ι	Ι
Junk or Salvage Yards										Ι
Laboratories for scientific research, testing and experimental development that can be performed with minimal adverse impact on, and pose no special hazard to, the environment and the community									Ι	Ι
Mechanical, automotive, trucking, agricultural/forestry and contractors' or builders' equipment and supplies									Ι	Ι
Marine oriented commercial and industrial activities.									<b>II</b> 10	<b>II</b> 10
Micro Brewery*				<u>II</u> 5,7			<u>II</u>	<u>II</u>	<u>II</u>	<u>II</u>
	RSF	RMF	<del>OPN</del>	CTC	<del>CWK</del>	CNH	<b>CSR</b>	CMR	<b>ILM</b>	<b>IGM</b>
Printing and Publishing									Ι	Ι
Recycling centers						II	Π		Ι	Ι
Sales of items manufactured on-site									II	II
<u>Skating rink - indoor</u>								II	<u>III</u>	<u>III</u>
Vehicle towing and storage services									<u>II</u>	<u>II</u>
Vocational Schools									Ι	Ι
Winery/brewery									Ι	Ι
Wood Products	_								Ι	Ι
	RSF	RMF	OPN	CTC	СWК	CNH	CSR	CMR	ILM	IGM
RETAIL TRADE AND SERVICE	1	1		1	1	1	1	1	1	
Automobile sales—new or used					I		I	I	II	
Bed and Breakfast*	П	II		<b>II</b> 1	I	I	Ι	Ι		
Brew/Pub				Ī	Ī	Ī	Ī	Ī		
Cart vendors				Ι	II					

	RSF	RMF	<b>OPN</b>	CTC	<b>CWK</b>	<u>CNH</u>	CSR	CMR	ILM	IGM
Cemeteries, Mausoleums and Columbaria	III	III								
Convenience stores including gasoline sales and/or a car wash facility					II	II	Ι			
Crematorium	III	III								
Entertainment (e.g., theaters, video game arcades, etc., except adult motion picture theaters and other uses as described in Chapter 17.70, Sexually Oriented Business (SOB) Overlay Zone) (O)				<b>I</b> 7	Ι	Ш	Ι	Ι		
Fitness Center/Sports Club				II	<u>II</u>	<u>II</u>	Ī	Ī	<u>II</u>	
Formula take-out food restaurant with drive- through					Ι		Ι	Ι		
Formula take-out food restaurant <b>without</b> drive- through				I7	Ι		Ι	Ι		
Hotels, Motels, Inns*				I7	Ι		Ι	Ι		
Home Occupation, Major* (G, H)	П	Π								
Home Occupation, Minor* (F, H)	Ι	Ι								
Kennels* ( <mark>¥⊻</mark> )					II		II	II	II	
Minor Vessel Repair Shop						Ι	Ι		Ι	Ι
Mixed Commercial/Residential		III		I4,7	<b>I</b> 4	<b>I</b> 4	<b>I</b> 4	I4		
Mortuaries, Funeral Homes and Funeral Chapels	Ш	Ш		<u>II_{5,7}</u>	Ш		Ш			
Personal and professional services*				<u>I_{5,7}</u> I _{5,7}	Ι	Ι	Ι	Ι		
Pet Shop*				Ī	Ī	Ī	Ī	Ī		
Professional Offices-(K)		III		<b>Ⅰ</b> <del>5,7</del> <u>Ⅰ</u> 7	Ι	Ι	Ι	Ι	II8	I8
Restaurants				<b>I</b> 7	Ι		Ι	Ι	<b>H</b> 11	II11
Retail sales and services <b>with</b> drive-through businesses* (I)					Ι		Ι	Ι	II	
Retail sales and services <b>without</b> drive-through businesses				I7,12	Ι	I7	Ι	Ι		
Retail Sales & Services with screened outdoor storage				<u>₩5,7</u> <u>Ⅲ</u> 5	II		II	II	Ι	Ι
Second Hand/ <u>Consignment</u> -Retail Stores (J)				I7,12	Ι	I7	Ι	Ι		
Sexually Oriented Business* (E)										
Small engine repair				Ŧ	T	Ι	I	T	I	
TavernsUses which service the automobile (e.g., gasoline service station, car wash, minor/major				I7	I II	<b>I</b> 13	I	I	I	
vehicle repair shops)						T				
Veterinarian clinics* $(\underbrace{\times V})$						I7	II	II		
Caretaker Residence ( <mark>MK</mark> )	т	T	т.,	т.	T	т	T	T	I	I
Temporary Uses (US)	I17	I17	I17	I18	<b>I</b> 17	<b>I</b> 17	I17	I17	I17	I17
Wholesale Sales with Limited Retail Sales	RSF	RMF	OPN	СТС	CWK	CNH	II CSR	II CMR	ILM	IGM
TRANSPORTATION										
Park and ride lots*					II	II	Ι	II		
Park and ride lots, Shared Use*	II	II							II	Ι
Parking as principal use				П	Ι		Ι	Ι	II	Ι
Transit Facilities				I14						

1	1	1	1	1	1	1	1	1	1	1
	<u>RSF</u>	<u>RMF</u>	<u>OPN</u>	<u>CTC</u>	<u>CWK</u>	<u>CNH</u>	<u>CSR</u>	<u>CMR</u>	ILM	<u>IGM</u>
UTILITIES										
Public and private utility buildings and structures (L)	Π	Π	II	Π	Π	Π	Π	II	Π	Π
Communication Antennas, Cat 1 (PN)	Ι	Ι	Ι	Ι	Ι	Ι	Ι	Ι	Ι	Ι
Communication Antennas, Cat 2 (QO)	II		II	Ι	Ι	Ι	Ι	Ι	Ι	Ι
Communication Antennas, Cat 3 (RP)			II		II		II	II	Ι	Ι
Communication Towers and Monopoles ( $Q$ -S)			<b>II</b> 19		<b>II</b> 19		<b>II</b> 19	II 19	II 19	II 19
				~~~~~~~~~~~~~~~~~~~~~~~~~~~~~~~~~~~~~~~	~~~~		~~~			
	<u>RSF</u>	<u>RMF</u>	<u>OPN</u>	<u>CTC</u>	<u>CWK</u>	<u>CNH</u>	<u>CSR</u>	<u>CMR</u>	ILM	<u>IGM</u>
WHOLESALE TRADE-STORAGE										
Self-service storage facilities; provided, that no outside storage is visible from adjoining properties and public rights-of-way						III				
Warehousing (wholesale, bulk retail and trade)								III		

I = Type I Permitted Use

II = Type II Administrative Use

III = Type III Conditional Use

* = Defined Term

Letters and numbers refer to footnotes and regulatory notes within sections 17.15.030 and 17.15.040.

Table 17.15.030 Footnotes

The following numbers correspond to the numbers identified at the intersection of land use and use district lines in Table 17.15.

- 1. Only existing residential uses are permitted. Standards applicable to the RSF-5 zoning district shall apply to such single-family dwellings.
- 2. Only existing duplex dwelling units are permitted.
- 3. Only one duplex unit allowed per legal parcel.
- 4. Commercial/residential mixed use developments; provided, that the residential units are located above the ground floor.
- 5. Not permitted on the ground floor on Pacific Avenue South between Oak and Maple Street.
- 5. Not permitted on the ground floor on Pacific Ave., South between Oak and Maple Streets.
- 6. Social and fraternal clubs and lodges the principal activity of which is a service customarily carried on as a business is not permitted.
- 7. Building footprints not exceeding five thousand square feet are permitted; provided, that facilities shall screen all outdoor storage except for outdoor storage for agricultural produce sales, or landscaping retail sales. Buildings of a footprint greater than five thousand square feet, but less than ten thousand square feet may be allowed through administrative review.
- 8. Use is limited to a shared-use in the same structure as a permitted use.
- 9. Such goods or products include:
 - a. Mechanical, automotive, marine, trucking, agricultural/forestry and contractors' or builders' equipment and supplies
 - b. Winery/brewery
 - c. Printing and publishing
 - d. Wood products
 - e. Furniture and fixtures
 - f. Computer and electronic equipment and products
 - g. Food products
- 10. Water dependent uses shall be confined to the designated Shoreline areas.

- 11. Food service is allowed as an administrative use for the convenience of employees and clearly subordinate to the primary use of the property. In reviewing the administrative use application for a food service use, the following standards shall apply:
 - a. The use is limited in size so that it functions as a service intended for the convenience of employees;
 - b. The use is located in the interior of the site and is fully screened from public streets;
 - c. No additional parking shall be allowed;
 - d. No additional signage is authorized;
- 12. In the Downtown Design Overlay District (DDO), retail use up to five-thousand-square-foot building footprint is permitted and between five-thousand-square-foot and fifteen-thousand-square-foot building footprint per building may be permitted through administrative review.
- 13. Use is restricted to minor auto repair services (lubrication and oil change, tune up). Any vehicles remaining on site for more than seventy-two hours shall be screened in accordance with outdoor storage development standards.
- 14. All public transportation stations shall be located at the city of Kelso multi-modal transportation facility.
- 15. Limited to no more than one sale for each quarter of the year and no sales event shall last more than two consecutive days.
- 16. Allowed in the RSF-15 zone only.
- 17. Requires a Temporary Use permit.
- 18. Active recreation facilities shall only be considered for location in designated city parks as listed in the adopted Park Plan.
- 19. Height up to a maximum 75', depending on coverage objectives.

17.15.040 Regulatory Notes

The following regulatory notes apply to the corresponding uses listed in Table 17.15:

- A. Single-family dwellings shall be constructed consistent with the following standards:
 - 1. Only one dwelling unit allowed per legal parcel.
 - 2. Shall have a width of not less than 14 feet at the narrowest point of the first story (excluding architecturally designed entrance ways);
 - 3. Trailers, recreational vehicles or tents may not be used for human habitation or dwelling purposes
 - 4. Attached garages shall be placed in the rear of the lot if at all possible.
- B. Mobile Home Parks and Subdivisions are subject to following standards.
 - 1. The minimum site requirements for expansion of existing and proposed mobile home subdivisions are as follows:
 - a. Minimum zoning area: Three acres;
 - b. Density: As determined by the underlying zoning density requirement;
 - 2. No building or structure in a mobile home park or subdivision shall exceed the building height restrictions set forth for single-family residential dwelling units.
 - 3. Every mobile home park and subdivision locating within the city shall be connected to city sanitary sewers. This standard applies to any expansion of existing parks or subdivisions and to all proposed mobile home parks and subdivisions.
 - 4. Every mobile home park and subdivision, and/or expansion of the same, locating within the city shall be connected to the city water supply system.
 - 5. Every mobile home park and subdivision, and/or expansion of the same, locating within the city shall supply the necessary public power utilities to each and every unit proposed therein. Such utilities shall be placed underground except in those situations where this could be proven to be dangerous to humans and animals.

- 6. All mobile home parks and subdivisions, and/or expansion of the same, shall submit, along with accompanying site development plans, proof of compliance with provisions for flood hazard protection as set forth in KMC 18.12.210 through 18.12.310.
- 7. Not less than ten percent of the total gross buildable area of the park or subdivision shall be designed and maintained as a recreational area for the occupants of the park or subdivision. The location of the recreation area will be in a safe and secure area of the park or subdivision and separated from passing automobile traffic by a cyclone fence not less than four feet in height as measured from ground level.
- 8. Setbacks in all mobile home parks and subdivisions shall be as follows:
 - a. Mobile home parks:
 - i. Front setback: Ten feet from front property line;
 - ii. Side setback: Five feet, including carports, garages and accessory buildings;
 - iii. Rear setback: Ten feet from rear property line.
 - b. Mobile home subdivisions:
 - i. Front setback: Twenty-five feet from front property line or fifty-five feet from street centerline, whichever is greater;
 - ii. Side setback: Five feet from each side property line;
 - iii. Rear setback: Fifteen feet from rear property line.
 - c. All setbacks shall be measured from the nearest corner or wall to the appropriate property or site line.
- 9. Permanent structures located within any mobile home space shall be used for storage only, have a maximum area of thirty-five square feet, and shall be located not less than six feet from any mobile home. These structures shall be uniform in design and included in the plans submitted to the Planning Commission. All permanent structures shall comply with the Uniform Building Code as adopted by the city.
- 10. All mobile home park and subdivision streets and rights-of-way shall conform to the standards set forth in Title 16 of this code.
- 11. Access driveways shall be provided to each mobile home space and shall have a minimum width established by the city engineer;
 - a. No access driveway or curb cut providing ingress or egress to a mobile home park or subdivision shall be located closer than fifty feet from any public street intersection, as measured from the street right-of-way lines at the nearest side of the intersection;
 - b. Access drives and walkways within the park or subdivision shall be hard surfaced according to the specifications established by the city engineer.

C. Family Home Services<u>Halfway houses-, Group homes and Transitional housing</u> are subject to the following standards

- 1. One off-street parking space is required for each on-shift, nonresidential employee in addition to the residential parking requirements. Residential driveways are acceptable access ways.
- 2. Access streets, parking and/or loading areas shall be sufficient to safely accommodate the number of estimated vehicle trips generated by the use.
- 3. No structured area for active play or play structures may be located in the front yard. In the event of double frontage or similar situations, the director or designee shall determine which yard would have the least visual impact to the neighborhood.
- 4. Family child day care homes located within multifamily residential uses shall not be operated from a combination of dwelling units.
- 5.4. The site shall conform to the lot size, building size, setback and lot coverage requirements of the zoning district.
- 6.5. Provide an off-street drop-off/pick-up area;
- 7. File a child care registration form with the city as provided by the Community Development Director;

<u>8.6.</u>Comply with all business licensing requirements;

- 9.7. No structural or decorative alteration is permitted in a residential zone if that alteration changes the residential character of an existing residential structure or is incompatible with surrounding residences;
- 10. Hours of operations shall not be conducted before 5:00 a.m. or after 9:00 p.m. in residential zones;
- **H.8** An on-site vehicle turnaround, or separate entrance and exit points, and passenger loading area must be developed for review and approval by the city engineer;
- 12.9. The site must be landscaped in a manner compatible with adjacent residences in residential zone according to a plan approved by the community development department.
- D. <u>Child</u> Day Care Centers <u>(all types)</u> shall meet the following standards:
 - 1. Within Residential districts a sight-obscuring fence of at least four feet in height as approved by the review authority shall be provided to separate any outdoor play area from adjoining lots.
 - 2. Structure(s) shall meet building, sanitation, health, traffic safety and fire code requirements.
 - 3. A minimum of one off-street parking space shall be provided for each on-shift employee plus one space per twelve persons served.
 - 4. An on-site vehicle turnaround, or separate entrance and exit points, and passenger loading area must be provided. The city shall specifically consider the location and appearance of the proposed turnaround or access in determining compatibility with surrounding uses.
 - 5. A child day care center shall not be located within three hundred feet of another day care center, except for any child day care center that is an accessory use in a community service facility, as described in subsection g of this section.
 - 6. No child day care center shall be located in a private family residence unless the portion of the residence where the children have access is used exclusively for the children during the hours the center is in operation, or is separate from the usual living quarters of the family.
 - 7. A child day care center, if sited on the premises of an operating community service facility, such as a private or public school, place of worship, community center or library, and is associated with that activity, shall be considered accessory to the principal use of the property concerned.
- E. Sexually Oriented Businesses are only permitted in accordance with the provisions of KMC 17.30.
- F. Minor home occupations shall meet all of the following criteria:
 - 1. Minor home occupations are limited to those of a service character, but may include limited retail sales directly related to the home occupation.
 - 2. Minor home occupations shall be conducted within the dwelling unit and/or attached garage by members of the family residing in the dwelling only.
 - 3. There shall be no outside storage of materials, supplies, or display of goods or equipment of any kind related to the minor home occupation, except for one commercial vehicle as it pertains to the home occupation.
 - <u>4.</u> Any need for any customer parking created by the home occupation shall be provided off street, in a location other than the required front yard setback.
 - 5. No on street parking of commercial vehicles is allowed and adequate driveway parking space or abutting on street parking shall be required to accommodate peak traffic expectancy.
 - 6. With the exception of existing driveways, no parking shall be allowed in setbacks or buffers.
 - 4. Hours of operation shall occur between 7:00 a.m. and 10:00 p.m.
 - <u>7.</u>
 - 5.8. There shall be no exterior evidence of the home occupation other than a permitted sign, that would cause the premises to differ from its residential character (e.g., outward physical appearance; lighting; the generation/emission of noise, fumes, or vibrations as determined by the

administrative official using normal senses and from any lot line; create visible or audible interference in radio or television reception or cause fluctuations in line voltage outside the home occupation; or on average increase vehicular traffic by more than two additional vehicles at any given time).

G. Major home occupations shall meet the following requirements:

- 1. Major home occupations may include services, small-scale retail sales of products, mail order businesses and storage of materials associated therewith.
- 2. Major home occupations shall be conducted by members of a family residing in the dwelling, except the administrative official may authorize the family to employ a limited number of non-resident individuals to assist with the home occupation on case by case basis.
- 3. A major home occupation may be conducted within the dwelling unit, attached garage, or a detached garage only. The outward appearance shall be secondary and subordinate to the primary use of the property and the purpose of the zoning district. There shall be no exterior evidence of the home occupation other than a permitted sign, that would cause the premises to differ from its residential character: (e.g., lighting; the generation/emission of noise, fumes, or vibrations as determined by the administrative official using normal senses and from any lot line; create visible or audible interference in radio or television reception or cause fluctuations in line voltage outside the home occupation; or on average increase vehicular traffic by more than two additional vehicles at any given time).
- 4. There shall be no outside storage of materials, supplies, or display of goods or equipment of any kind related to the home occupation, except one commercial vehicle as it pertains to the home occupation and employee parking.
- 5. Any need for customer or employee parking created by the home occupation shall be provided off street, in a location other than the required front yard setback.
- 6. No on street parking of commercial vehicles is allowed and adequate driveway parking space or abutting on street parking shall be required to accommodate peak traffic expectancy.
- 7. With the exception of existing driveways, no parking shall be allowed in setbacks or buffers.
- 5.8. Hours of operation shall occur between 7:00 a.m. and 10:00 p.m.
- H. <u>Uses not permitted as home occupations.</u> The following uses, by the nature of their operation or investment, have a pronounced tendency, once started, to increase beyond the limits permitted for home occupations, interfere with or impair the use and value of adjoining properties, or violate the restriction of no exterior evidence (e.g., outward physical appearance; outside storage of materials, supplies or vehicles; generate noise, dust, fumes, odors, electrical interference, vibrations, excessive traffic, etc.). Therefore, the uses listed below shall not be permitted as home occupations:
 - 1. Beauty salons and barber shops with more than one chair;
 - 2. Gift, craft, second hand stores;
 - 3. Kennel;
 - 4. Large item repair, including stoves, refrigerators, washers and dryers, etc.;
 - 5. Towing services;
 - 6. Trucking businesses or storage, except for the parking or storage of one commercial vehicle used solely by the owner/operator residing on the premises;
 - 7. Veterinary clinic.
 - 8. Cabinet making, woodworking or carpentry shops;
 - 9. Antique shops;
 - 10. Health salons, spas, gymnasiums, martial arts schools, dance studios, aerobic exercise studios;
 - 11. Machine and sheet metal shops;
 - 12. Motor vehicle, trailer or boat maintenance, repair, detailing, paint, and body shops;
 - 13. Taxidermist;
 - <u>14.</u> Upholstering

14.15. Taxi Services

- I. Drive-in business require a minimum number of off-street queuing spaces to minimize traffic hazards, pedestrian-vehicle conflicts, and the disruption of the commercial area street front.
 - 1. Drive-in businesses shall provide queuing spaces according to the following requirements:
 - a. Banks with drive-in facilities shall provide a minimum of five queuing spaces per lane when the number of lanes does not exceed two.
 - b. Banks with three or more drive-in lanes shall provide a minimum of three queuing spaces per lane.
 - c. Car washes shall provide a minimum of six queuing spaces.
 - 2. If the drive-in bank or car wash is located along either a principal arterial, a minor arterial or along a street with only one lane for moving traffic in each direction, the city engineer shall determine whether additional queuing spaces are necessary or whether access should be restricted.
 - 3. The city engineer shall establish the minimum number of queuing spaces needed for similar uses that are not listed above, using the quantities of subsection G1 as a guide
- J. <u>Public utility buildings, sewage pumping stations, electrical distribution substations and similar</u> developments necessary for the operation of utilities shall comply with the following requirements:
 - 1. If the installation is housed in a building, the building shall conform architecturally with surrounding buildings or the type of buildings that are likely to develop in the use district;
 - 2. Any un-housed installation on the ground, or housed installation that does not conform to the architectural requirements of subsection A of this section, shall be surrounded by sight-obscuring plantings:
 - 3. An un-housed installation of a dangerous nature, such as an electrical distribution substation, shall be enclosed by a cyclone security fence at least six feet in height;

4. All buildings, installations and fences shall observe the yard requirements for buildings in the district in which they are located, except that in residential use districts, the side yards shall each be not less than twenty-five feet in width.

Secondhand retail stores and shops shall not locate closer than three hundred feet from an existing secondhand retail store or shop (as measured in all compass directions from the exterior wall of the existing store or shop to the property line of the proposed store or shop).

- K. <u>Caretakers' and/or owners, operators residences are limited to one per parcel and are only permitted</u> where there is a principal use on the subject parcel.
- Professional offices include but are not limited to the following activities with no (or limited) retail activity, display, or storage of goods and materials:
- 1. Accountant;
- 2. Architect;
- 3. Attorney;
- 4. Engineer;
- 5. Surveyor;
- 6. Physician;
- 7. Dentist:
- 8. Insurance agent;
- 9. Real estate office;
- 10. Travel agency;

L. Public utility buildings, sewage pumping stations, electrical distribution substations and similar developments necessary for the operation of utilities shall comply with the following requirements:

- 1. If the installation is housed in a building, the building shall conform architecturally with surrounding buildings or the type of buildings that are likely to develop in the use district;
- 2. Any un housed installation on the ground, or housed installation that does not conform to the architectural requirements of subsection A of this section, shall be surrounded by sight-obscuring plantings;
- 3. An un-housed installation of a dangerous nature, such as an electrical distribution substation, shall be enclosed by a cyclone security fence at least six feet in height;
- 4. All buildings, installations and fences shall observe the yard requirements for buildings in the district in which they are located, except that in residential use districts, the side yards shall each be not less than twenty five feet in width.
- M. Caretakers' residences are limited to one per parcel and are only permitted where there is a principal use on the subject parcel.
- NL. Accessory buildings and structures shall not occupy any lot independent of the main building or structure. No permits will be issued for detached accessory buildings or structures unless a permit is also issued at the same time for the main building on the lot. No manufactured home, mobile home, trailer, bus, shipping container or railroad car may be stored, or converted to or used as a storage building, accessory building or for any other nonresidential use No detached accessory building or structure may occupy the front of any lot.
- ⊖M. Social Card Rooms: The location of any licensed gambling activity authorized by RCW
 9.46.0282 as it now exists or is hereafter amended is prohibited within three thousand five hundred feet of the location of any other such gambling activity. Likewise, no such gambling activity shall be located on the same arterial street as any other such gambling activity. In addition to the foregoing, any establishment where such gambling activity is to be engaged in shall be subject to the issuance of a conditional use permit in accordance with established procedures.
- **P-N**. Wireless Communication Facility Category 1 is subject to the following standards:
 - 1. The use shall be located on buildings or other structures. The Facility Category 1 may be located on buildings and structures that contain mixed uses.
 - 2. Antennas equal to or less than four feet in height and with an area of not more than five hundred eighty square inches in the aggregate (e.g., fourteen-inch diameter parabola or 2.6-foot by 1.5-foot panel) are exempt from the height limitation of the zone in which they are located. (For example, in some zones the maximum height of a building is thirty-five feet. A Facility I can go up to thirty-nine feet and still be within the height limit.) Placement of a Facility Category 1 antenna or related components on a nonconforming structure shall not be considered to be an expansion of the nonconforming structure.
 - 3. The shelter or cabinet used to house radio electronics equipment must be concealed from view and/or camouflaged. This can be accomplished through landscaping or other screening and through the use of compatible building materials.
 - 4. In single-family residential areas, a Facility I shall be separated from any other Facility I by a distance equal to or greater than five hundred linear feet.
 - 5. The Facility Category 1 antenna and components shall be the same color as the existing building, pole or support structure on which it is to be located.
 - 6. A building permit shall be required to construct a Facility I.
 - 7. Roof-mounted facilities must be set back a minimum of ten feet from the edge of the roof.

QO. Wireless Communication Facility Category 2 is subject to the following standards:

1. The Facility Category 2 antenna may be located on buildings and other structures.

- 2. The shelter or cabinet used to house radio electronics equipment must be concealed from view and/or camouflaged. This can be accomplished through landscaping, fencing or other architectural screening by using compatible building materials.
- 3. A Facility Category 2 antenna shall comply with the height limitation specified for all zones, except omni-directional antennas may exceed the height limitation by twelve feet. The permitted antenna height includes the wireless communication support structure. Placement of a Facility II antenna or related components on a nonconforming structure shall not be considered to be an expansion of the nonconforming structure.
- 4. The Facility Category 2 antenna and components shall be the same color as the existing building, pole or support structure on which it is to be located.
- 5. A building permit shall be required to construct a Facility 2.
- 6. Roof-mounted facilities must be set back a minimum of ten feet from the edge of the roof.
- 7. Category 2 facilities may be allowed in Residential zones through Type II review on buildings on lots used for non-residential purposes.
- **<u>RP</u>**. Wireless Communication Facility Category 3 is subject to the following standards:
 - 1. The shelter or cabinet used to house radio electronics equipment must be concealed and/or camouflaged.
 - 2. Facility Category 3 shall comply with the height limitation specified for all zones, except as follows: Omni-directional antennas may exceed the height limitation by fifteen feet. Placement of a Facility 3 antenna or related components on a nonconforming structure shall not be considered to be an expansion of the nonconforming structure.
 - 3. The Facility Category 3 antenna and components shall be the same color as the existing building, pole or support structure on which it is to be located.
 - 4. A building permit shall be required to construct a Facility Category 3.
 - 5. Roof-mounted facilities must be set back a minimum of ten feet from the edge of the roof.
 - **SQ**. Wireless Communication Facility Monopoles and Lattice Towers shall comply with the following performance standards:
 - 1. The maximum height of a monopole or lattice tower is sixty feet for one carrier or one hundred twenty feet if two or more carriers are located on the monopole or lattice tower. A permitted co-location monopole or lattice tower that does not have two or more carriers located on it for a period of one year or more shall be modified to conform to the single carrier height of sixty feet.
 - 2. The lot on which the monopole or lattice tower is to be constructed must be legally conforming.
 - 3. The facility must be screened in accordance with KMC 17.40
 - 4. Monopoles and lattice towers located in the light manufacturing (ILM) zone must be set back a minimum of one hundred feet from any residentially zoned property. The minimum setback along I-5 and/or SR-432 is one hundred feet.
 - 5. Antennas that extend above the wireless communications support structure shall not be calculated as part of the height of a monopole or lattice tower.
 - 6. Co-location on an existing support structure is to be permitted. A Facility 3 is the largest wireless communication facility allowed on a monopole or lattice tower.
 - 7. The shelter or cabinet used to house radio electronics equipment and the associated cabling connecting the equipment shelter or cabinet to the monopole or lattice tower must be concealed and/or camouflaged through landscaping, fencing, or other screening using compatible building materials and colors.
 - 8. A building permit shall be required to construct a monopole or lattice tower. (Ord. 3533 § 9, 2004)
 - 9. Antennas may not extend more than fifteen feet above their supporting structure, monopole, lattice tower, building or other structure. Site location and development shall preserve the pre-existing character of the site as much as possible. Wireless communication towers and accessory

equipment (equipment shelters and cabinets) shall be integrated through location, design, and color to blend in with the existing site characteristics to the extent practical. Existing vegetation around the facility shall be preserved or improved upon to provide vegetative screening. In the RSF-E zone, a minimum of two-thirds of the height of the monopole or lattice tower must be screened by existing vegetation when possible. Additional screening may be required by the community development director to mitigate visual impacts to adjacent properties or public rights-of-way as determined by site-specific conditions.

10. No equipment shall be operated above forty-five dba as measured from the nearest property line on which the attached wireless communication facility is located.

T<u>R</u>. Livestock are allowed within the RSF-15 zone subject to the following densities and standards:

- 1. Horses: One per eighty-seven thousand one hundred twenty square feet of lot area to a maximum of two horses per lot; or
- 2. Cows: One per eighty-seven thousand one hundred twenty square feet of lot area to a maximum of two cows per lot; or
- 3. Llamas: Two per eighty-seven thousand one hundred twenty square feet of lot area to a maximum of four llamas per lot; or
- 4. Sheep: Four per eighty-seven thousand one hundred twenty square feet of lot area to a maximum of eight sheep per lot; or
- 5. Goats: Four per eighty-seven thousand one hundred twenty square feet of lot area to a maximum of eight goats per lot; or
- 6. Chickens: One rooster/six hens per eighty-seven thousand one hundred twenty square feet of lot area to a maximum of one rooster/six hens per lot; or
- 7. Pigeons: Twelve pigeons per twenty-one thousand seven hundred eighty square feet of lot area to a maximum of twenty-four pigeons per lot;
- 8. There must be a minimum distance of not less than forty feet between a building for human habitation and a structure housing livestock or poultry;
- 9. Livestock and poultry shall not be located any closer than one hundred feet from any residential building on an adjacent lot and no less than 50 feet from the property line of an adjacent vacant parcel capable of development. Confined feeding areas or structures to house livestock or poultry shall not be located closer than two hundred feet to any pre-existing residence on adjacent properties;

U.<u>S</u> Temporary Uses.

- 1. There are two (2) types of temporary uses, special eventsseasonal and emergencies:
 - a. <u>Special events include but are not limited to uses Seasonal uses are directed towards a special event or holiday such as:</u>
 - i. Carnivals
 - ii. Christmas Tree Sales
 - iii. Farmer's Markets
 - iv. Festival or Street Fairs, including Block Parties
 - v. Parades
 - vi. Parking Lot/Outdoor Sales Events
 - vii. Seasonal sale of agricultural products grown off-premise
 - <u>vii</u>. A temporary sales office or mobile home in conjunction with a construction project; and <u>viii</u>. Temporary fund-raising and other civic activities in commercial zoning districts
 - b. Emergency uses are occasioned by an unforeseen event, such as fire, windstorm or flood including:
 - i. A mobile home, recreational vehicle or other temporary structure for a residential purpose in a residential zone, or;

- ii. A mobile office or other temporary structure for a business purpose in a commercial or industrial zone;
- 2. Nothing within this section is intended to circumvent the strict application of those permitted uses within the underlying zoning districts. Time limits shall be strictly enforced.
- 3. All temporary uses addressed in this section shall be located on private property and not in the public rights-of-way.
- <u>34</u>. Approval Criteria.
 - a. <u>Seasonal and s</u>pecial events. The administrative official shall approve, approve with conditions or deny a request for approval of a special event subject to compliance with all of the following criteria:
 - i. The event occurs for no longer than 45 days in a calendar year on the approved event site;
 - ii. The event is permitted in the underlying zoning district or within the approved event site;
 - iii. The applicant has proof of the property owner's permission to place the event on his/her property;
 - iv. There will be no parking utilized by the customers and employees of the temporary event which is needed by the property owner to meet his/her minimum parking requirements;
 - v. The event does not interfere with adequate vision clearance, and shall not obstruct pedestrian access on public rights-of-way;
 - vi. Conditions as may be required by the building official and/or Fire Marshal to determine compliance with minimum building, fire and life safety codes; and
 - vii. Adequate provisions for trash disposal and sanitary facilities shall be provided.
 - viii. The applicant will be required to show a certificate of insurance covering the proposed special event.
 - b. Unforeseen emergencies. The administrative official shall approve, approve with conditions or deny a request of an unforeseen/emergency situation(s) subject to compliance with of all of the following criteria:
 - i. The need for the use is the direct result of a casualty loss such as fire, windstorm, flood or other severe damage by the elements of a pre-existing structure or facility previously occupied by the applicant on the premises for which the permit is sought;
 - ii. There exists adequate and safe vehicular ingress and egress when combined with the other uses of the property;
 - iii. There exists adequate parking for the temporary use;
 - iv. The use will pose no hazard to pedestrians in the area of the use;
 - v. The use will not create adverse off-site impacts including noise, odors, vibrations, glare or lights which will affect adjoining uses;
 - vi. The use can be adequately served by sewer or septic system and water, if applicable; and
 - vii. The length of time that the temporary building will be used is the maximum needed to address the hardship but no longer than one year. With the exception that a temporary use approval may be renewed once by the Administrative Official for a period not to exceed one year.
- 4. The regulations in this section shall not apply to:
 - a. Garage/estate sales conducted on private residential properties subject to the following criteria:
 - i. Sales last no longer than three (3) consecutive days; and
 - ii. Sales are held no more than four (4) times in a calendar year; and
 - iii. Sales are conducted on the owner's property. Multiple-family sales are permitted if they are held on the property of one of the participants.
 - iv. No garage sale signage is allowed within the public right-of-way. Signs on private property must have the written permission of the property owner.
 - b. On-site construction office during the period of construction, but no longer than six months. A single six month extension may be granted upon written request, provided the applicant

shows good cause for granting the extension. The approved extension shall be the minimum necessary to achieve completion of the project.

↓T.Not more than one accessory apartment, as defined, may be allowed on a parcel. The following criteria shall apply:

- 1. The accessory apartment shall be located within an owner-occupied, site-built single-family dwelling or its accessory garage within 50 feet of the primary residence.
- 2. The accessory apartment shall not exceed 800 square feet and shall be reviewed to ensure compatibility with surrounding uses.
- 3. One additional paved, off-street parking space is required.
- 4. The accessory apartment shall share access with the primary dwelling.
- 5. Adequate utility service shall be confirmed.
- 6. A restrictive covenant shall be recorded on the property to preclude the separate sale or division of the accessory apartment from the single-family dwelling.
- ₩<u>U</u>. The following criteria shall govern the review and approval of a temporary manufactured home, or park model (defined in 17.08.140), for occupancy by an aged, infirmed or incapacitated relative or by one or more relatives (by blood or marriage) engaged in care giving for the aged, infirmed or incapacitated person:
 - 1. Such temporary home shall only be considered on residential properties of two acres or greater.
 - 2. Such home shall be for temporary placement for a period of one year, subject to review prior to renewal by the Administrative Official;
 - 3. The aged, infirmed or incapacitated person must be related by blood or marriage to the caregiver;
 - 4. The property must be owned by either the caregiver or the aged, infirmed or incapacitated relative;
 - 5. Such temporary permit shall be issued only for the purpose of providing one temporary housing unit on the same lot as the existing residence, in reasonably close proximity to each other, with the intent of sharing utility systems and to minimize negative effects on adjacent uses;
 - 6. If more than one residence already exists on the property, the Reviewing Official shall not issue a permit for a temporary unit under this section;
 - 7. Seventy-five (75) years of age is considered aged for purposes of this section. Individuals less than 75 years of age shall be required to furnish a written statement by a licensed medical doctor or osteopath, indicating that the patient is not physically or mentally capable of independent living and is dependent on a relative being close by for personal physical care assistance;
 - 8. The caregiver shall be physically capable of providing the needed personal physical care;
 - 9. Financial hardships, taking care of the property and other convenience arrangements not relating to age or infirmity shall not be considered grounds for which a permit can be issued;
 - 10. Sewage disposal shall be by connection to the existing sanitary sewer outlet located on the property. No additional side-sewer connections to the collector line shall be permitted, unless required otherwise by the City Engineer.
 - 11. The temporary unit shall conform to setback requirements of Kelso Municipal Code, and shall not be permitted within the 100-year floodplain or other critical area;
 - 12. Temporary manufactured homes shall meet the following siting requirements:
 - a. Have permanent steps or inclined planes affixed to all entrances;
 - b. Maintain a minimum eighteen inch crawl space under the entire unit;
 - c. Have permanent skirting or sidewalls installed to enclose all areas between the lower edge of the outside walls and the ground;
 - d. Be placed and anchored per the manufacturer's installation instructions or per the design of a professional engineer or architect licensed in Washington {WAC 296-150M-610 (1) (C)};

- 13. If the placement of the temporary home would violate the provisions of any deed restriction or subdivision covenant for the property, the application shall be returned or denied without prejudice until the covenant issue is resolved;
- 14. No additional road approaches, access roads or accessory structures to serve the temporary residence shall be permitted, unless determined to be acceptable by the City Engineer, as appropriate. The temporary unit shall be located within one hundred feet of the existing residence on the property unless this would conflict with subsection (11) above, or if other bonafide physical site constraints would prohibit compliance;
- 15. A covenant, to which the City is a party, shall be recorded with the County Auditor stating that the temporary dwelling and any related improvements do not vest the property with any right to subdivide or convert the temporary dwelling to a permanent dwelling, except in conformance with the Kelso Municipal Code;
- 16. The temporary unit shall be removed within 90 days if the temporary unit is no longer occupied by the person(s) for which the permit was issued, or the permit has expired and was not renewed.
- XV. All kennels (as described in Section 17.08.120) and veterinarian clinics (as described in Section 17.08.230) shall be provided with indoor sleeping areas, in order to minimize nighttime noise impacts to neighboring properties.